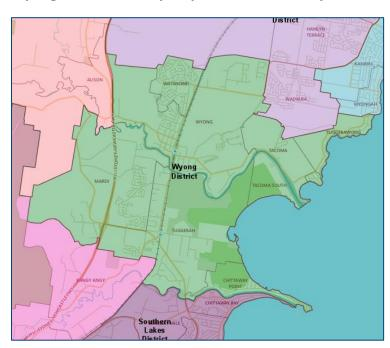
Where are we?

Wyong planning area is bounded by the locality of Warnervale, the Pacific Highway, the suburb of Wadalba, Jensen Road, the locality of Wyongah and Saturday Street in the north, Tuggerah Lake in the east, Ourimbah Creek, the railway line, the locality of Kangy Angy, the Sydney-Newcastle Freeway and Old Maitland Road in the south, and the localities of Ourimbah and Wyong Creek, Yarramalong Road, the Wyong River and the Sydney-Newcastle Freeway in the west.



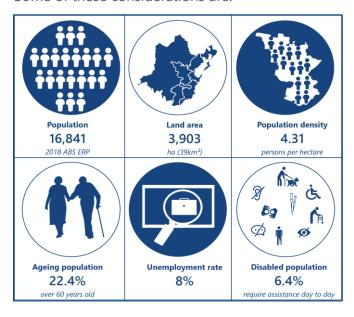
Suburbs

Wyong planning area encompasses the suburbs of Chittaway Point, Mardi, Rocky Point, Tacoma, Tacoma South, Tuggerah, Tuggerawong, Watanobbi and Wyong.

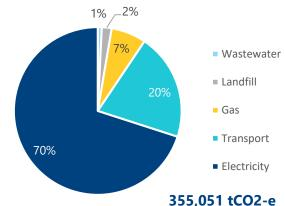


Who are we?

When considering how we plan for Climate Change, we must ensure all walks of life are considered. Some of these considerations are:



Wyong Emissions Profile 2016/2017

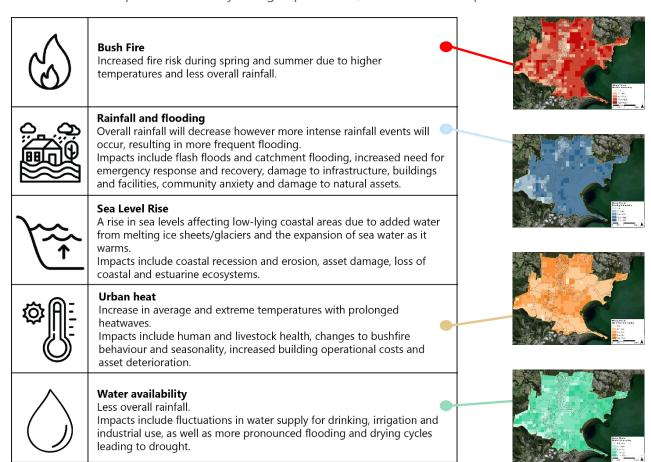


9% of the Central Coast region's total emissions

Climate Impacts in the Wyong Planning Area

The following impacts have been identified for the Wyong and surrounding areas.

Some of these impacts are already being experienced, with increases expected in the future:



Climate Action

Actioning climate impacts on the Central Coast has the potential to:

- Strengthen community resilience to climate hazards and natural disasters
- Help natural areas and ecosystems
- Reduce greenhouse gas emissions
- Lower Council's long-term infrastructure costs
- o Improve community wellbeing
- Lead energy efficiency and energy security initiatives
- Develop new industries
- Identify climate action measures into policies, strategies and planning

