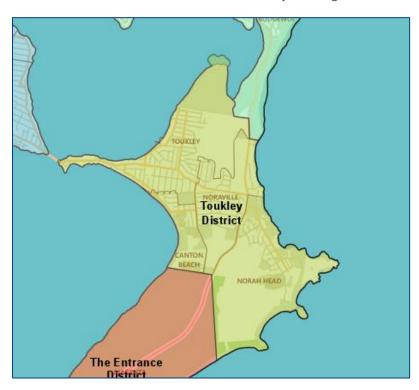
## Where are we?

Toukley planning area is bounded by Budgewoi Lake in the north and west, the locality of Budgewoi and the Tasman Sea in the east, and the locality of Magenta in the south.



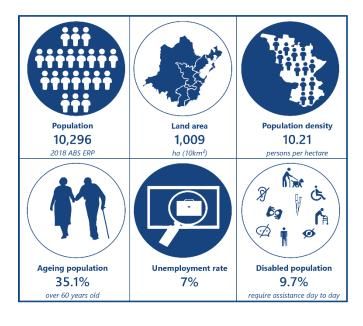
### **Suburbs**

Toukley planning area encompasses the suburbs of Canton Beach, Norah Head, Noraville and Toukley.

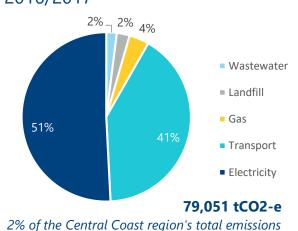


#### Who are we?

When considering how we plan for Climate Change, we must ensure all walks of life are considered. Some of these considerations are:




# Toukley Emissions Profile 2016/2017



# Climate Impacts in the Toukley Planning Area

The following impacts have been identified for Toukley and surrounding areas.

Some of these impacts are already being experienced, with increases expected in the future:



# Climate Action

Actioning climate impacts on the Central Coast has the potential to:

- Strengthen community resilience to climate hazards and natural disasters
- Help natural areas and ecosystems
- o Reduce greenhouse gas emissions
- Lower Council's long-term infrastructure costs
- o Improve community wellbeing
- Lead energy efficiency and energy security initiatives
- Develop new industries
- Identify climate action measures into policies, strategies and planning

