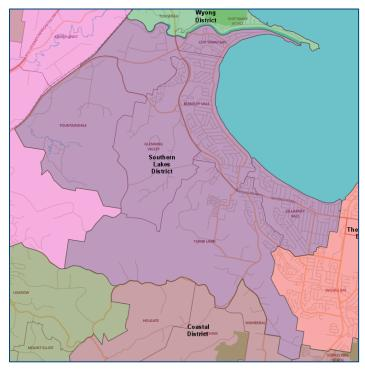
## Climate Action Factsheet Southern Lakes Planning Area

#CentralCoastCAP

#### Where are we?

Southern Lakes planning area is bounded by Ourimbah Creek in the north, Tuggerah Lake, Saltwater Creek, McLean Street, Kathleen White Crescent, McColl Park, Castlereagh Crescent, Eastern Road, Sherry Street and the suburb of Bateau Bay in the east, the suburbs of Forresters Beach and Wamberal, Tanderra Road, Tumbi Road, The Ridgeway and Cutrock Road in the south, and the locality of Ourimbah, Peach Orchard Road, Enterprise Drive and the railway line in the west.



#### Suburbs

Southern Lakes planning area encompasses the localities of Berkeley Vale, Chittaway Bay, Fountaindale, Glenning Valley, Killarney Vale and Tumbi Umbi.

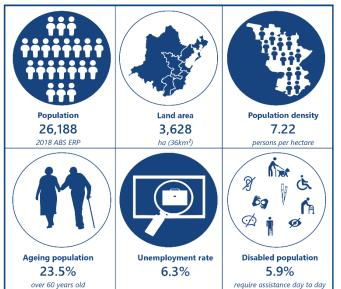
Central Coast

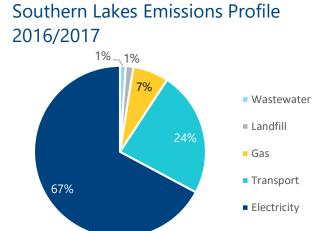
Council



#### Who are we?

When considering how we plan for Climate Change, we must ensure all walks of life are considered. Some of these considerations are:






**379,011 tCO2-e** 10% of the Central Coast region's total emissions

# Climate Action Factsheet Southern Lakes Planning Area

#CentralCoastCAP

## Climate Impacts in Southern Lakes Planning Area

The following impacts have been identified for Southern Lakes and surrounding areas. Some of these impacts are already being experienced, with increases expected in the future:



### **Climate Action**



Central Coast

Counci

Actioning climate impacts on the Central Coast has the potential to:

- Strengthen community resilience to climate hazards and natural disasters
- o Help natural areas and ecosystems
- Reduce greenhouse gas emissions
- Lower Council's long-term infrastructure costs
- o Improve community wellbeing
- Lead energy efficiency and energy security initiatives
- o Develop new industries
- Identify climate action measures into policies, strategies and planning