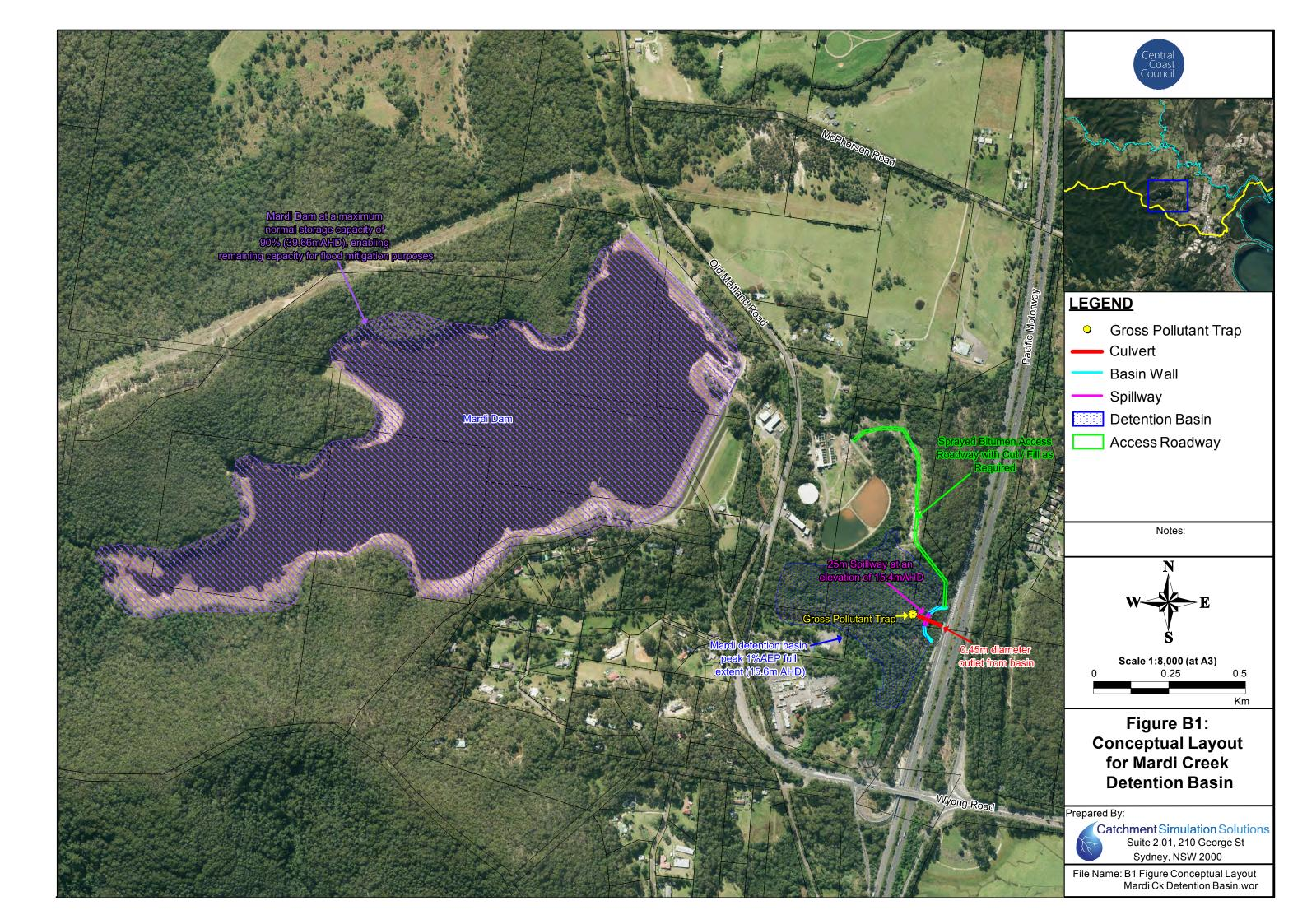
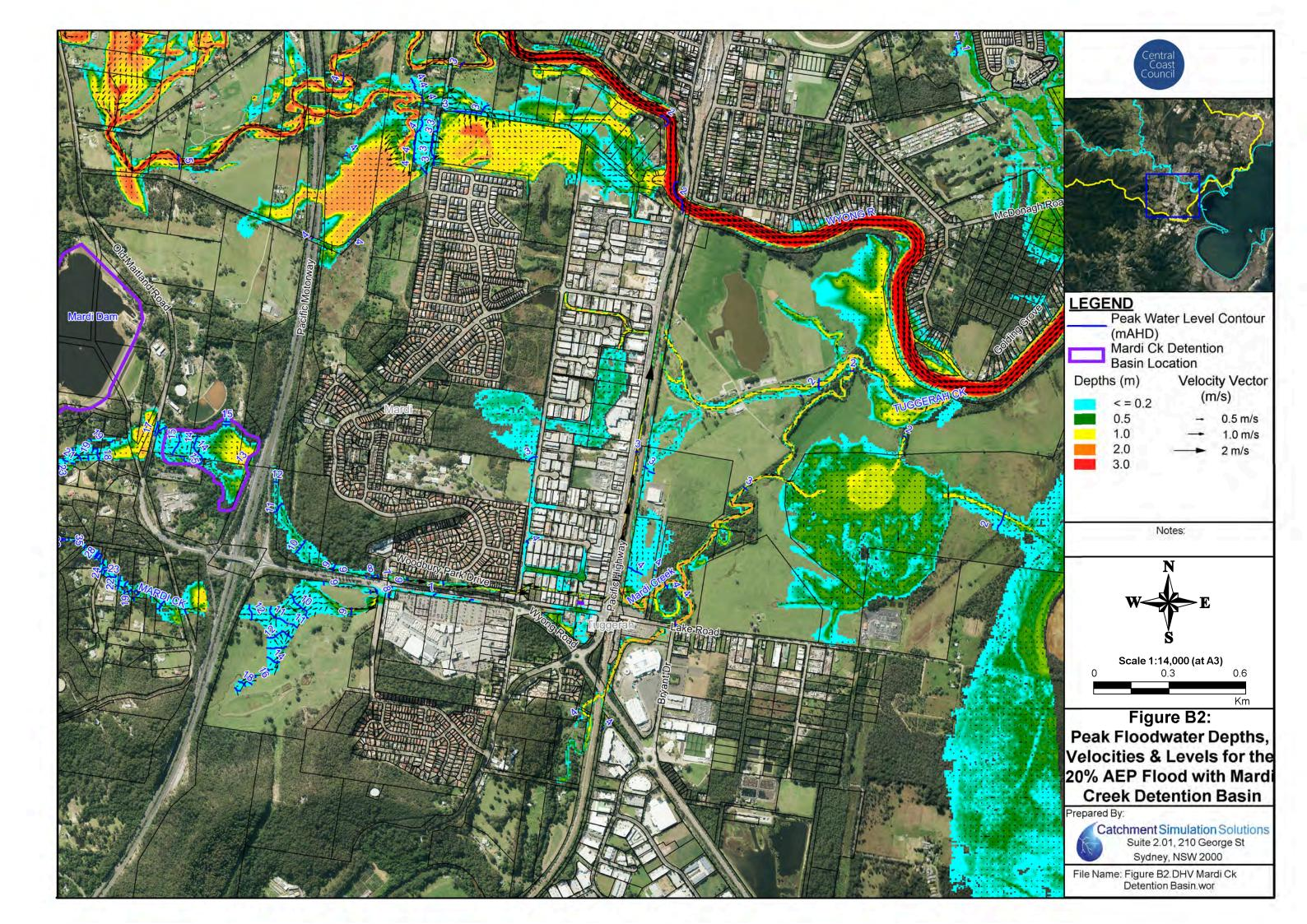
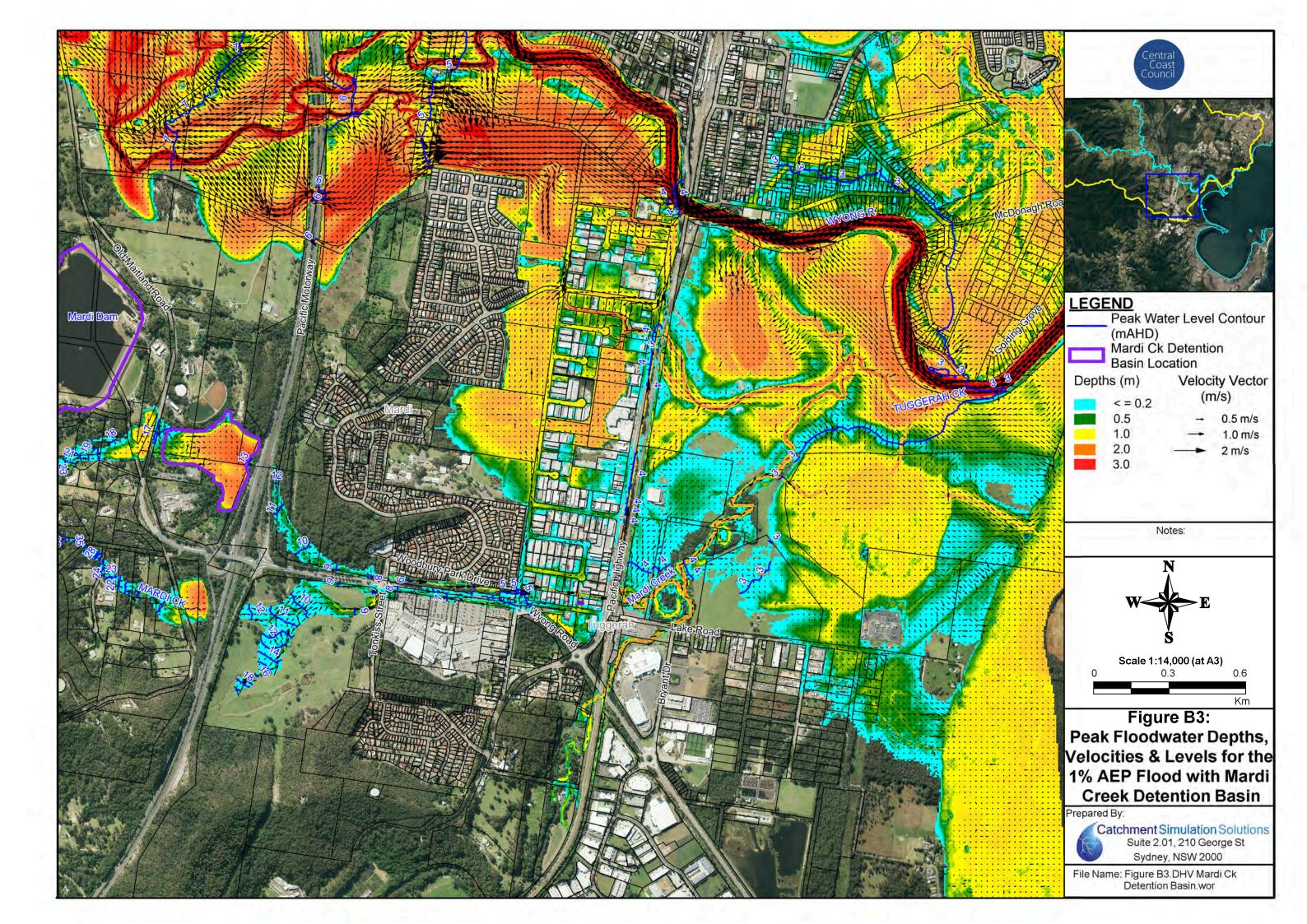


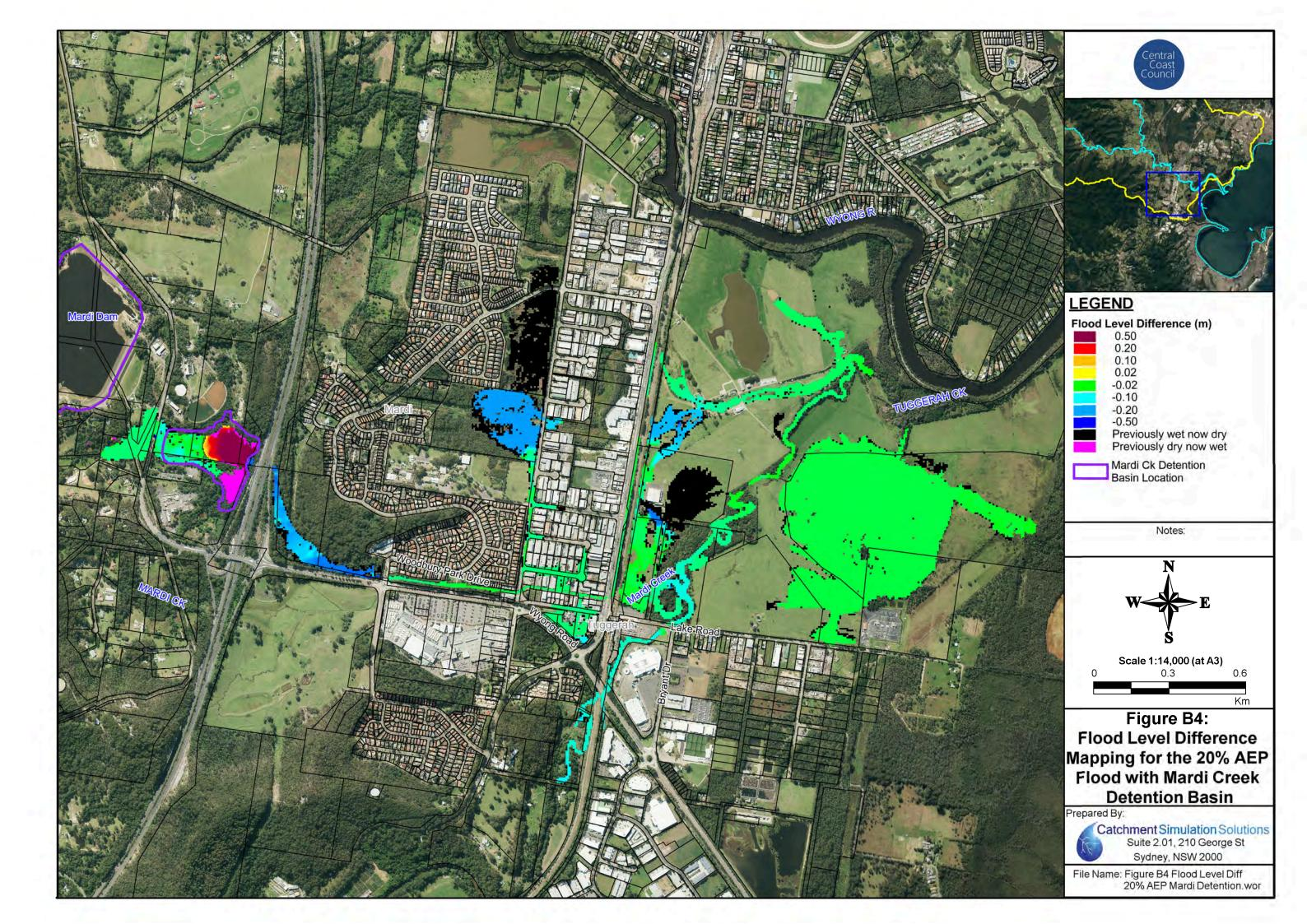


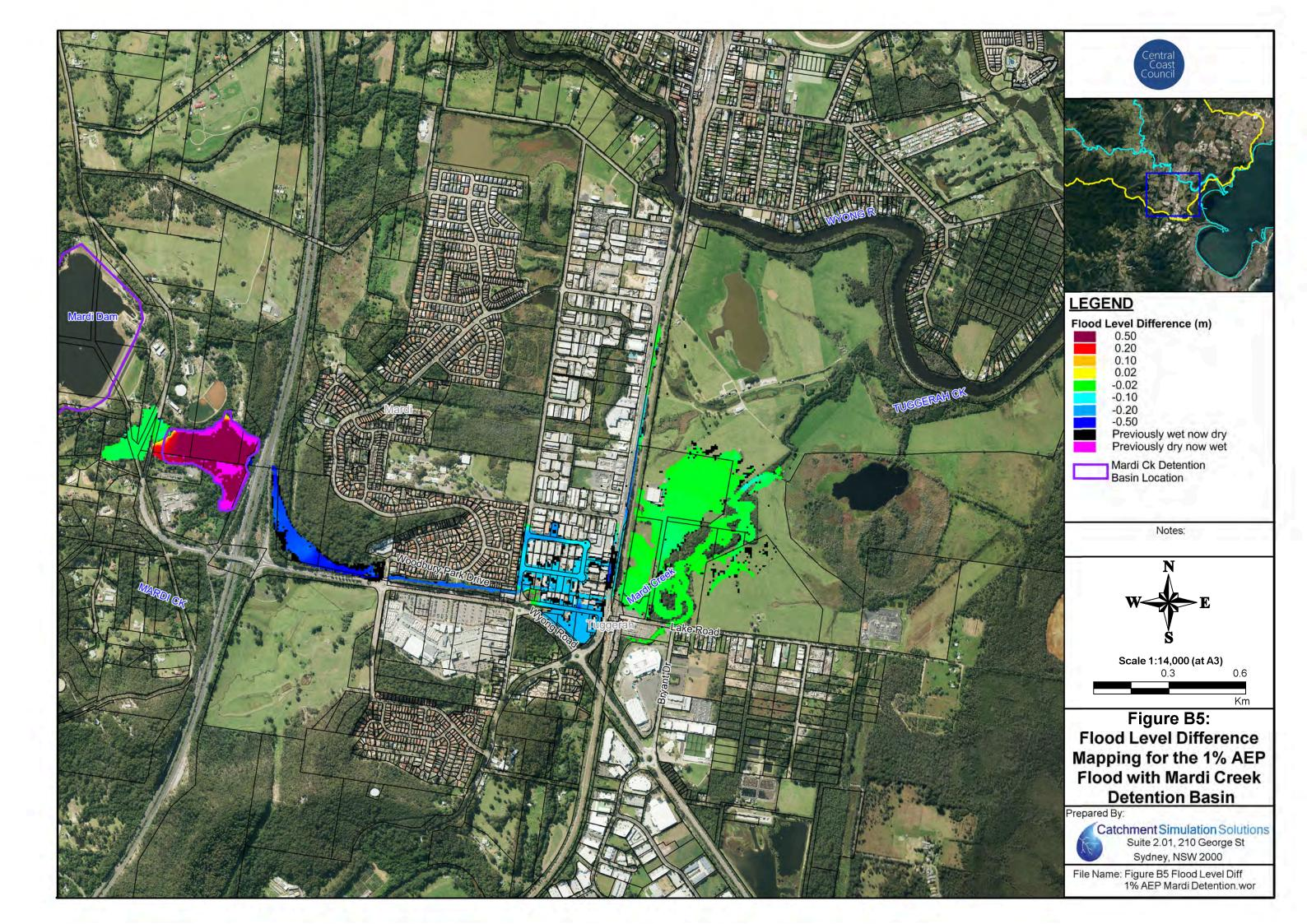
Mardi Creek Detention Basin







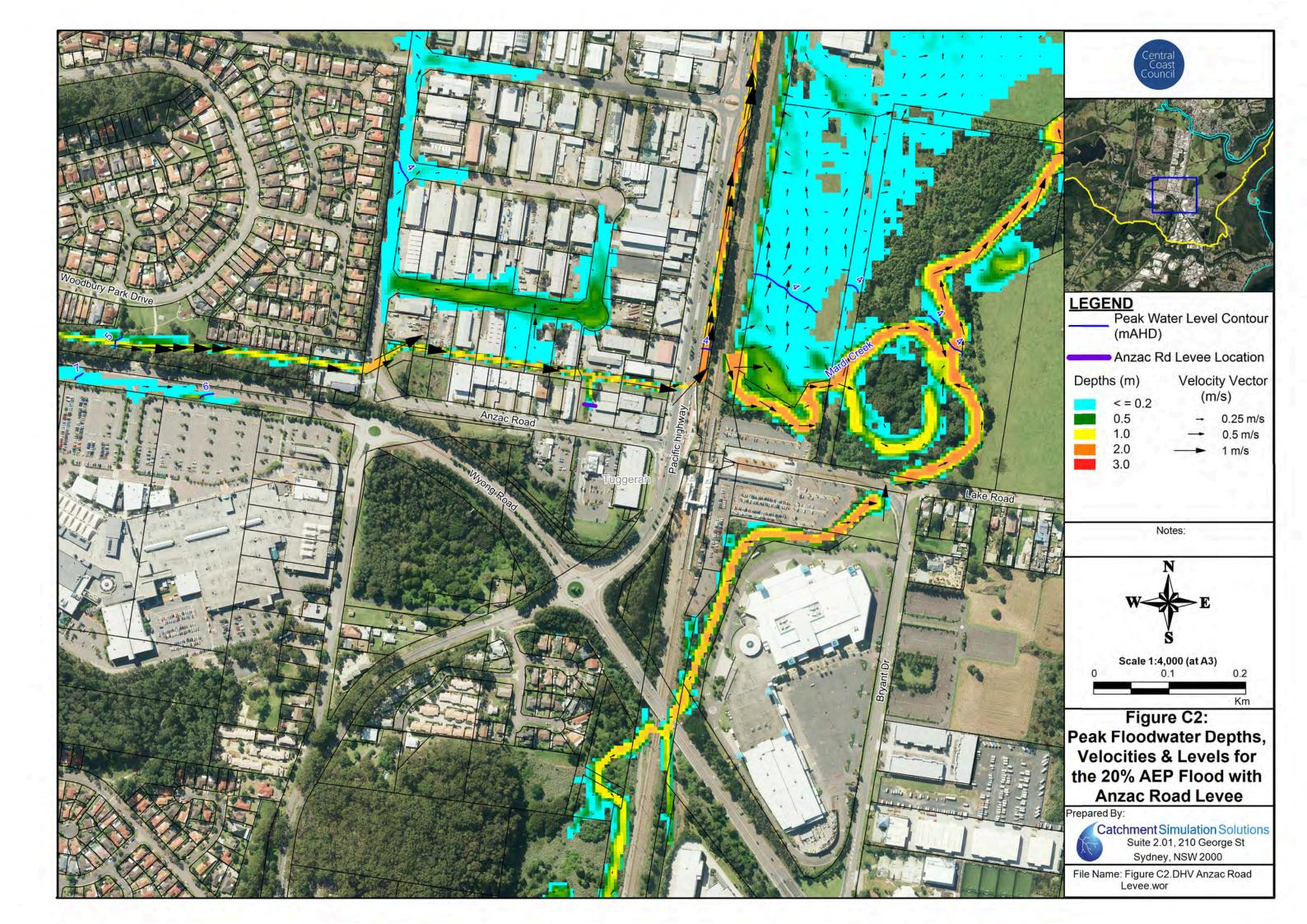


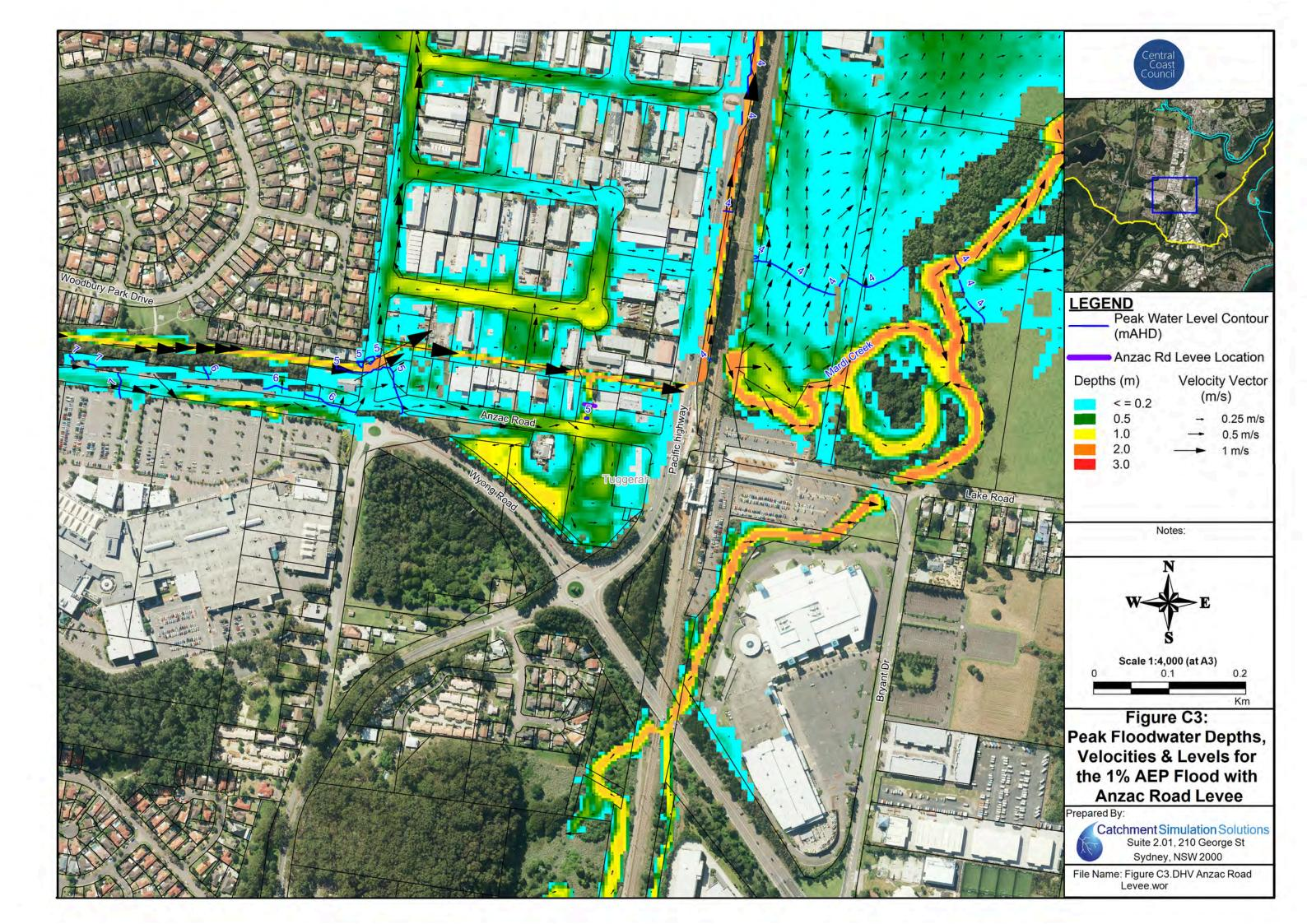



## MAP SET C

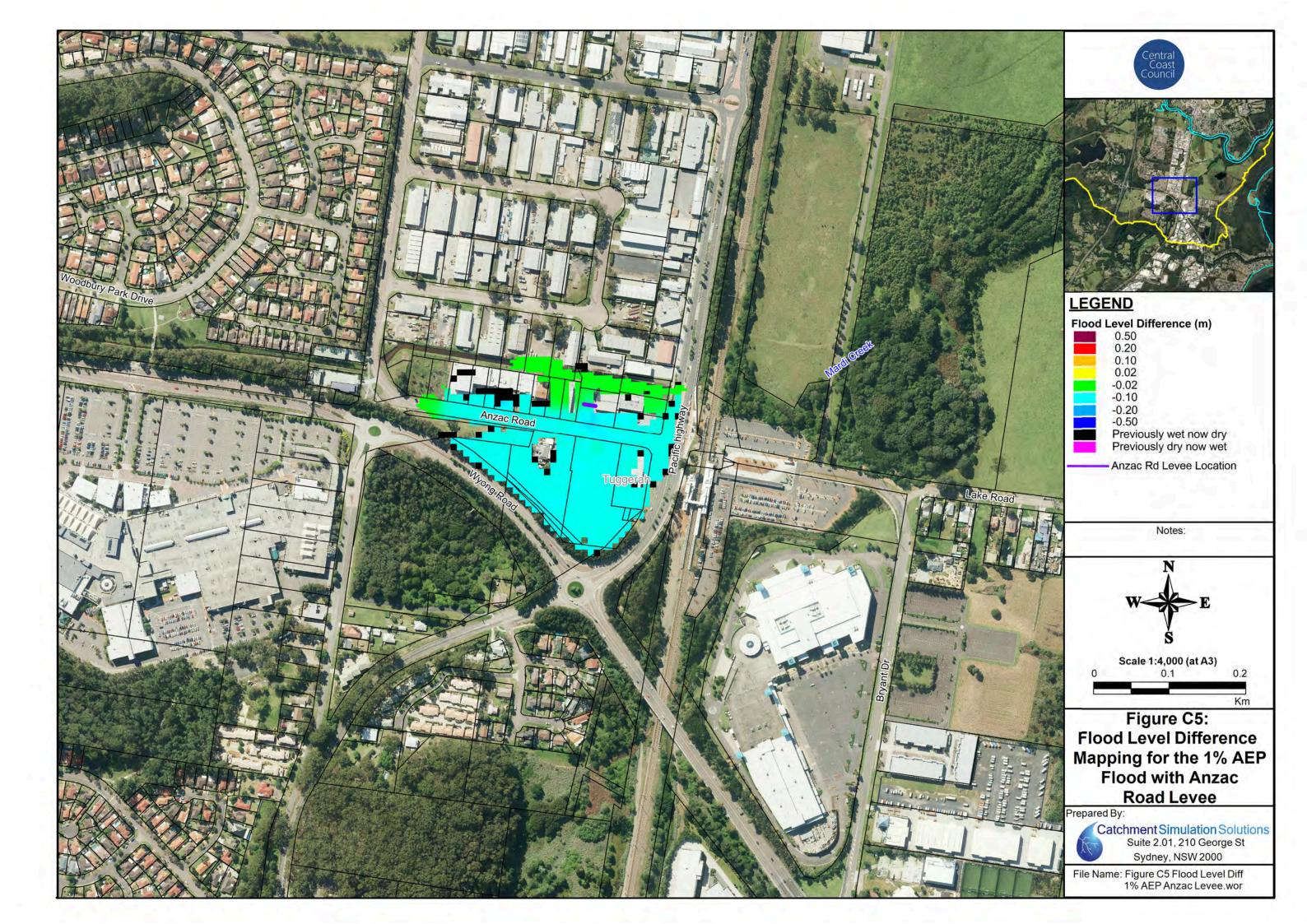
ANZAC ROAD LEVEE





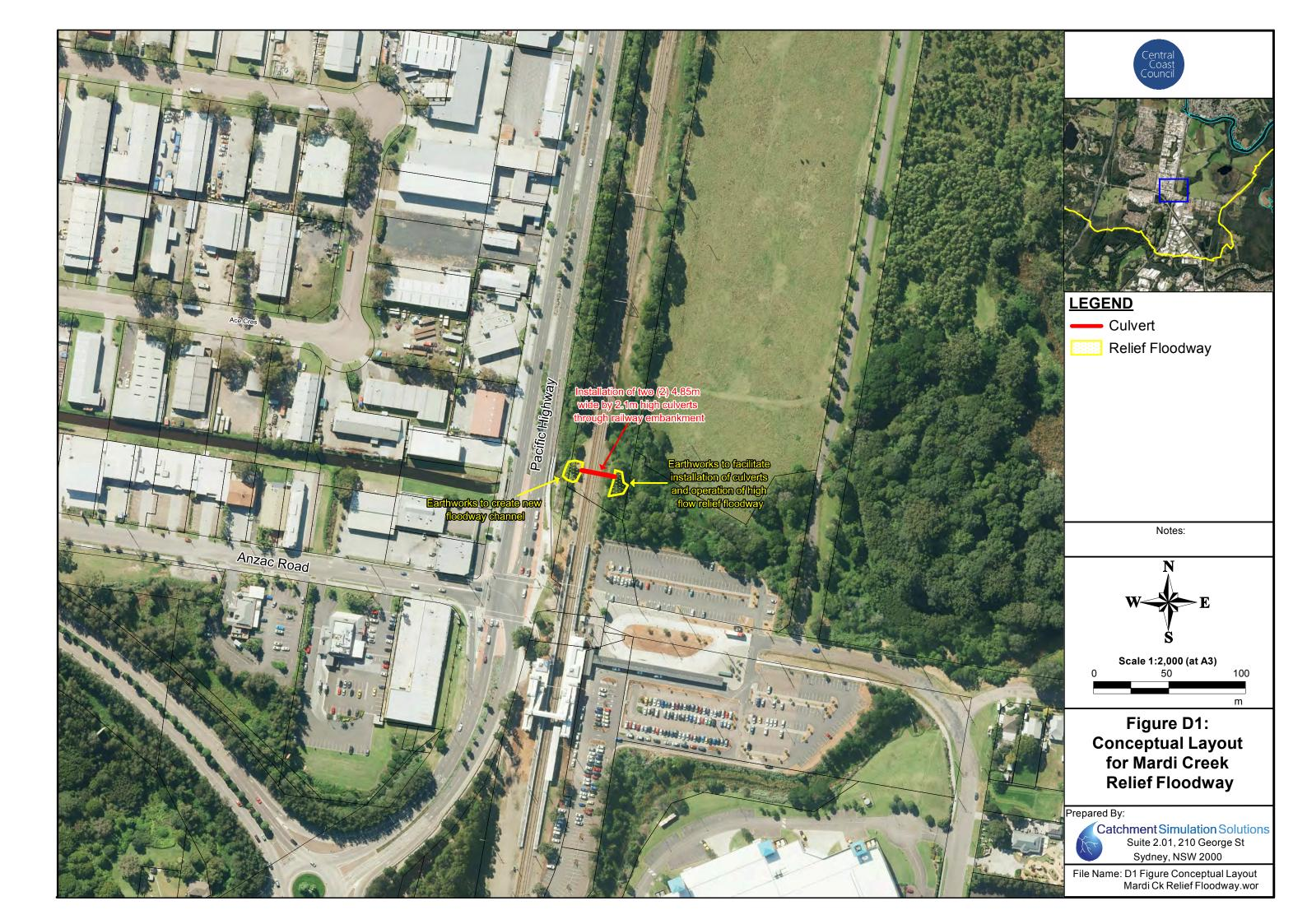


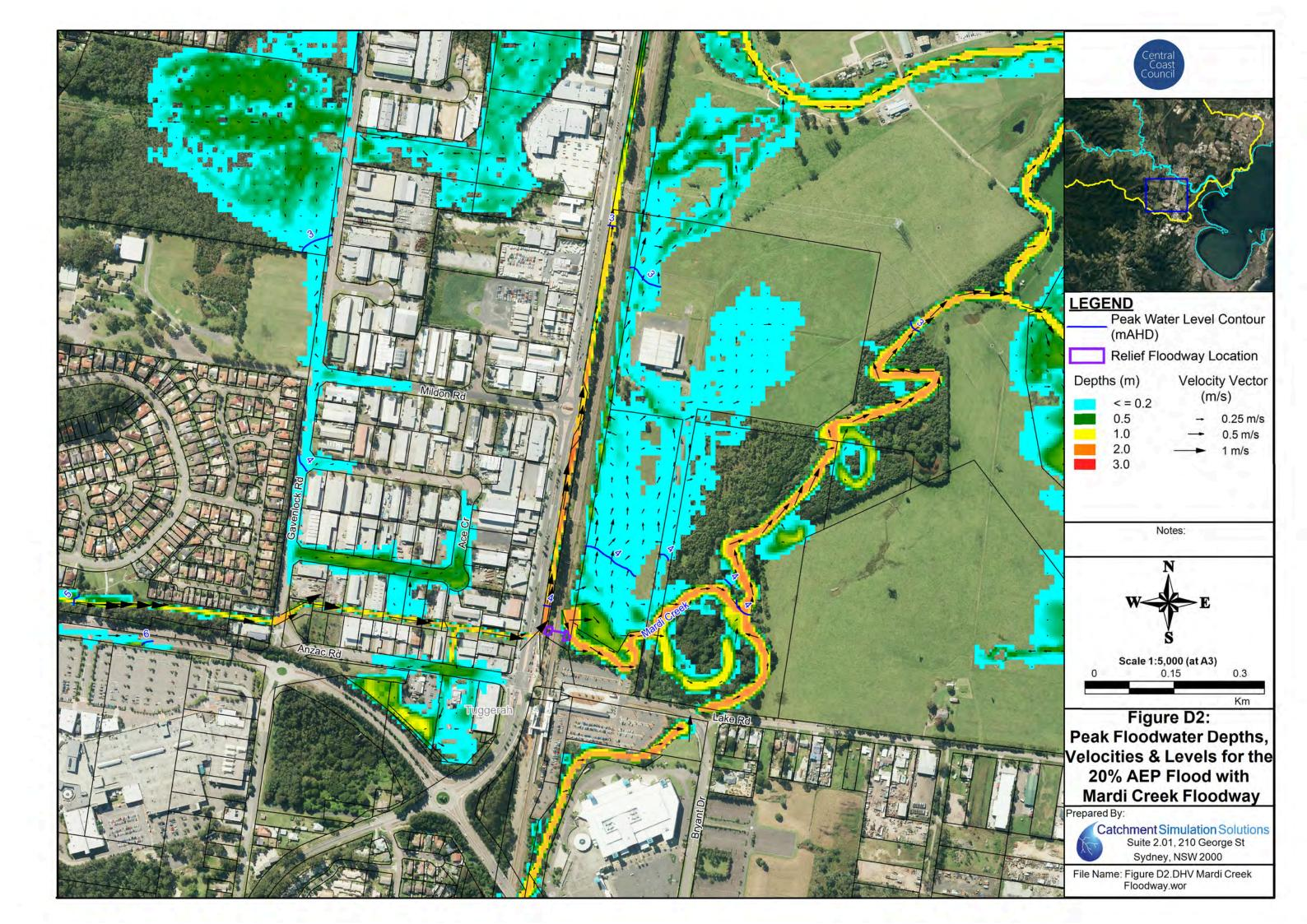


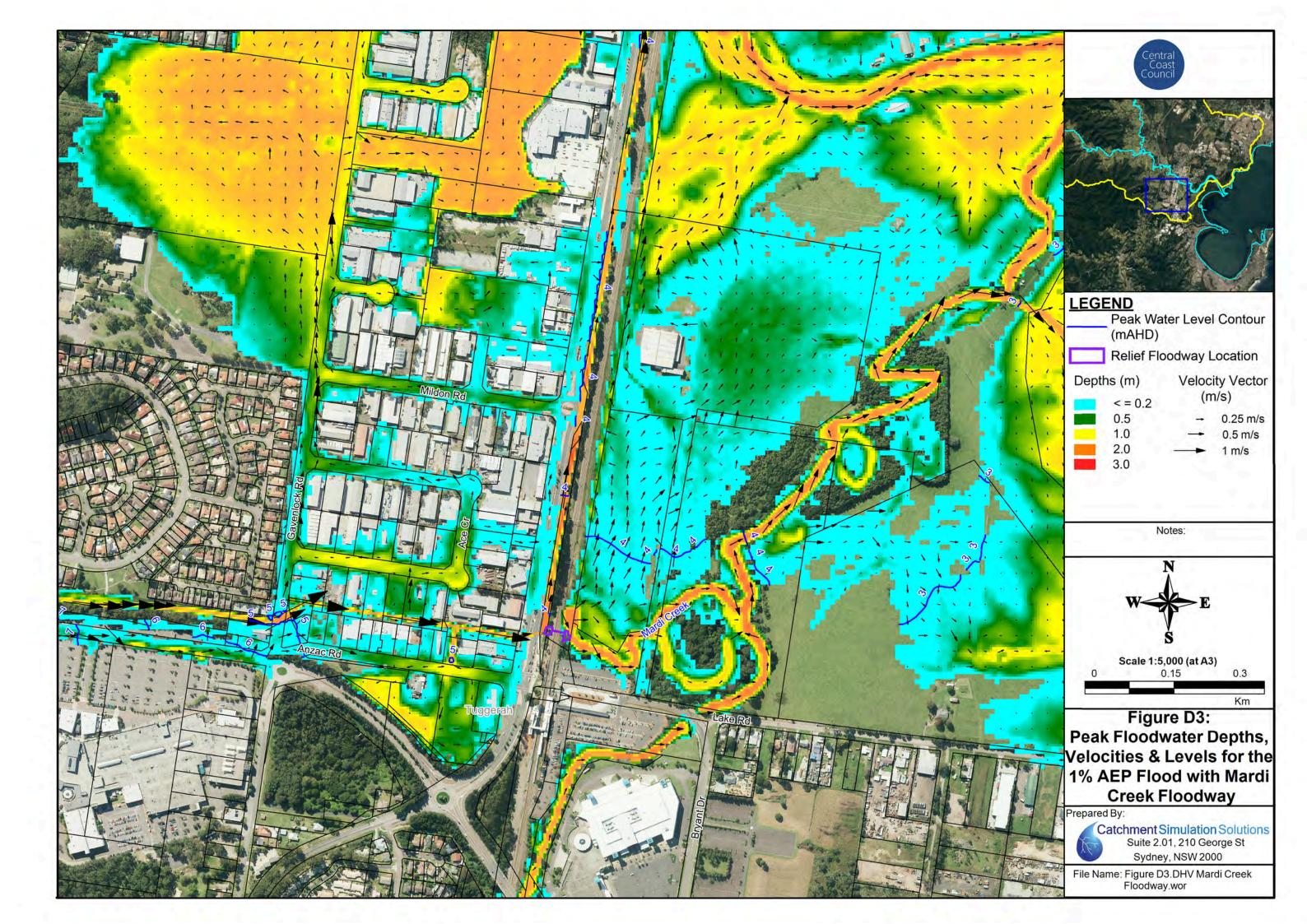


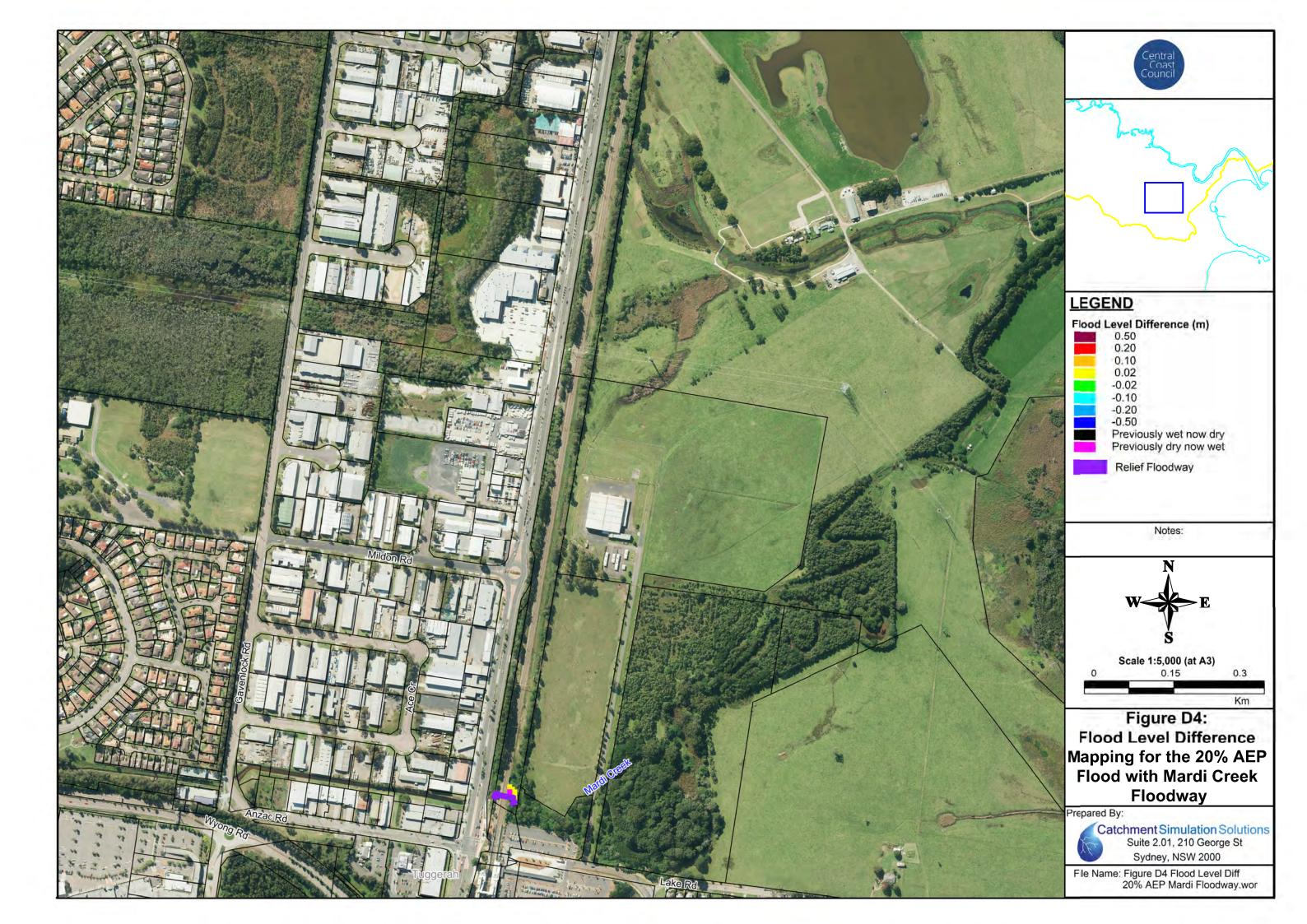
## MAP SET D

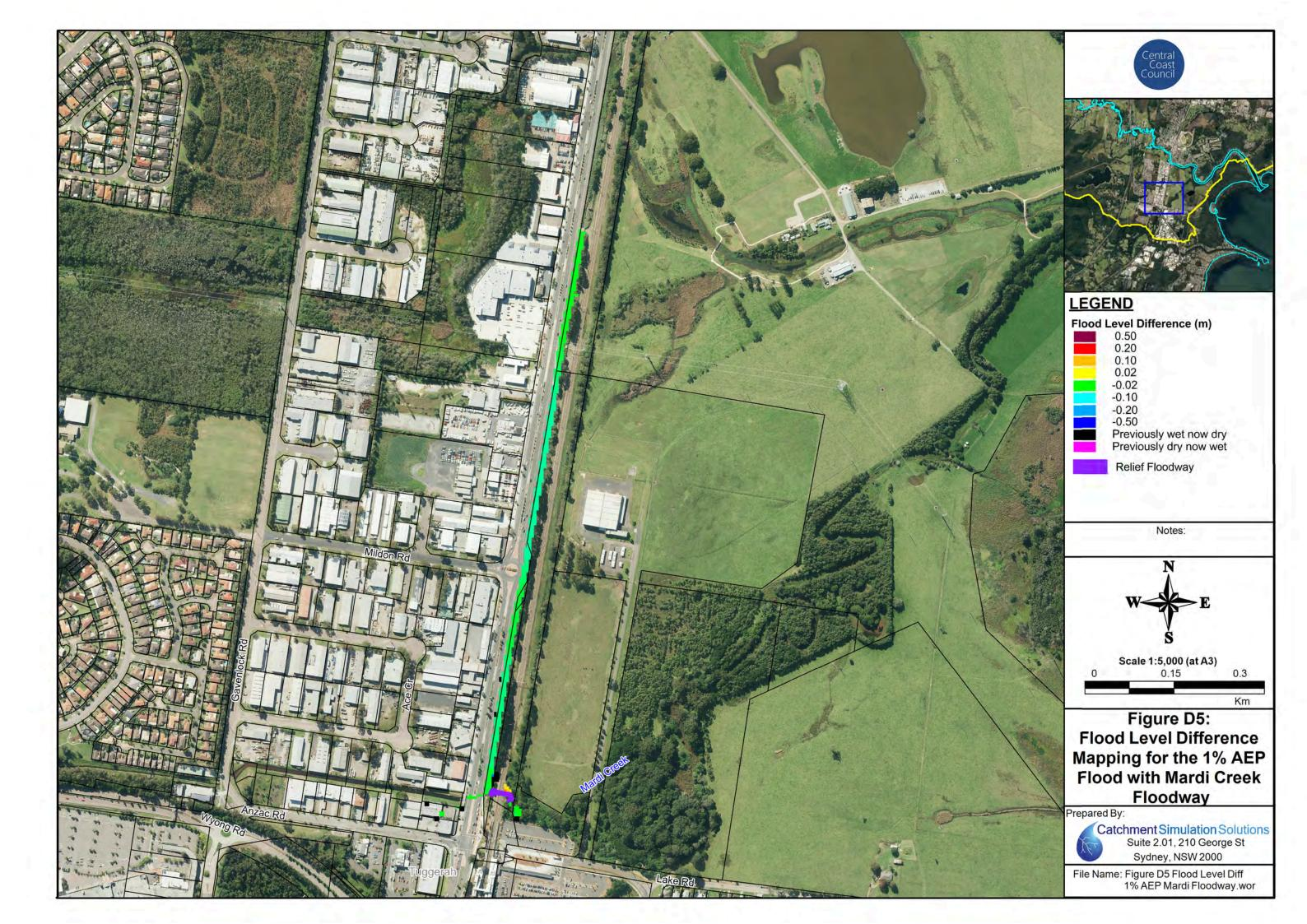
Mardi Creek Relief Floodway





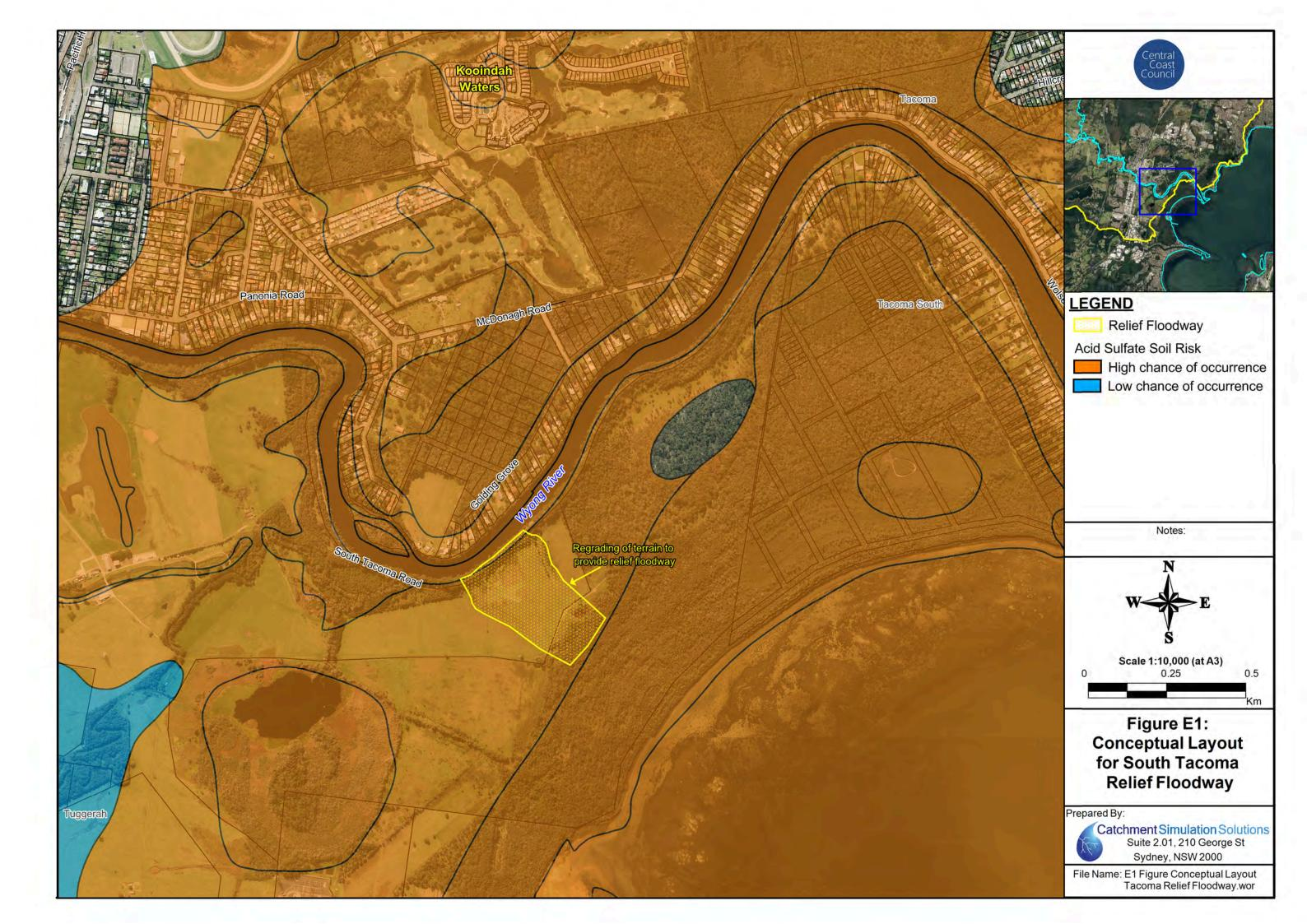


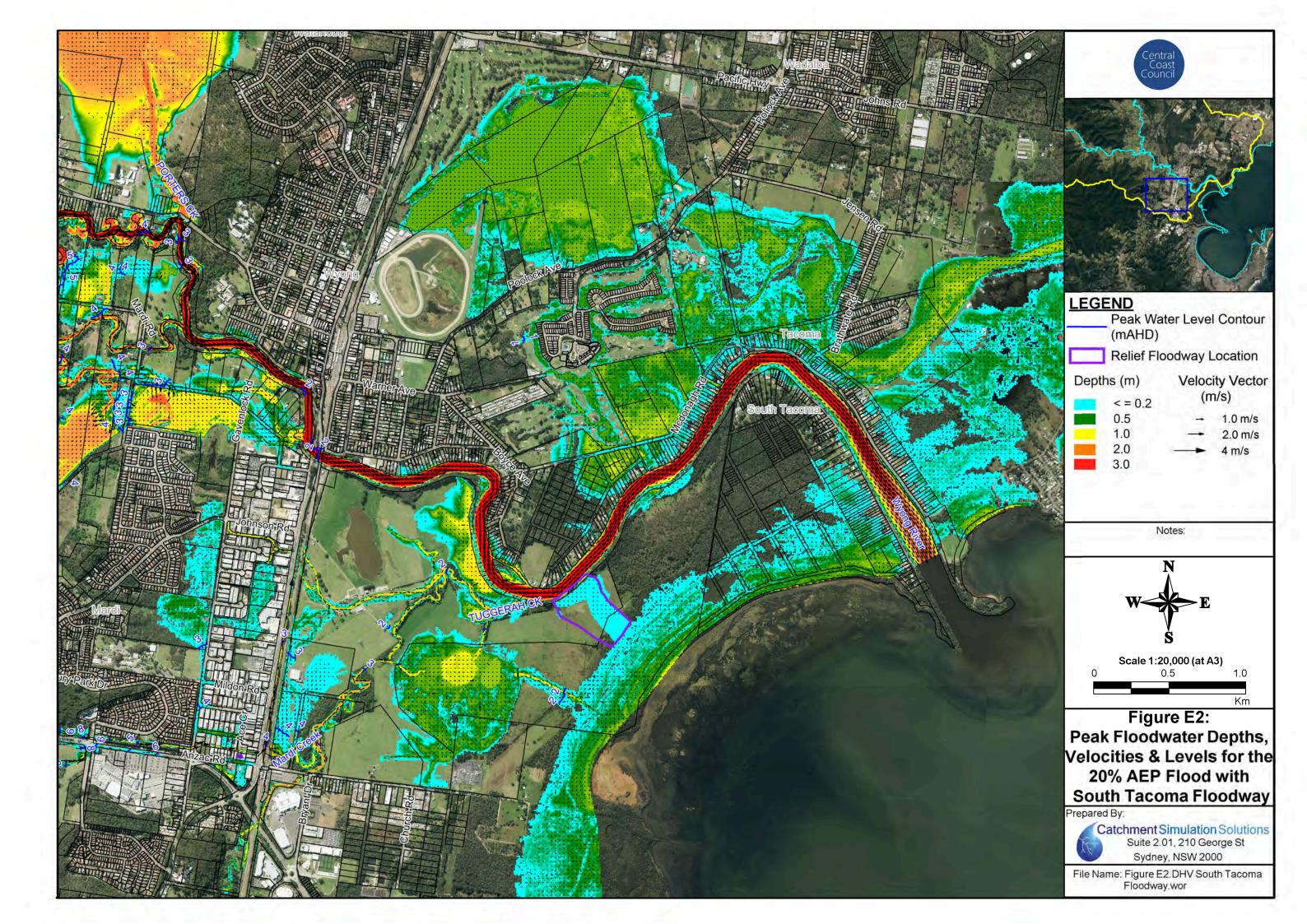


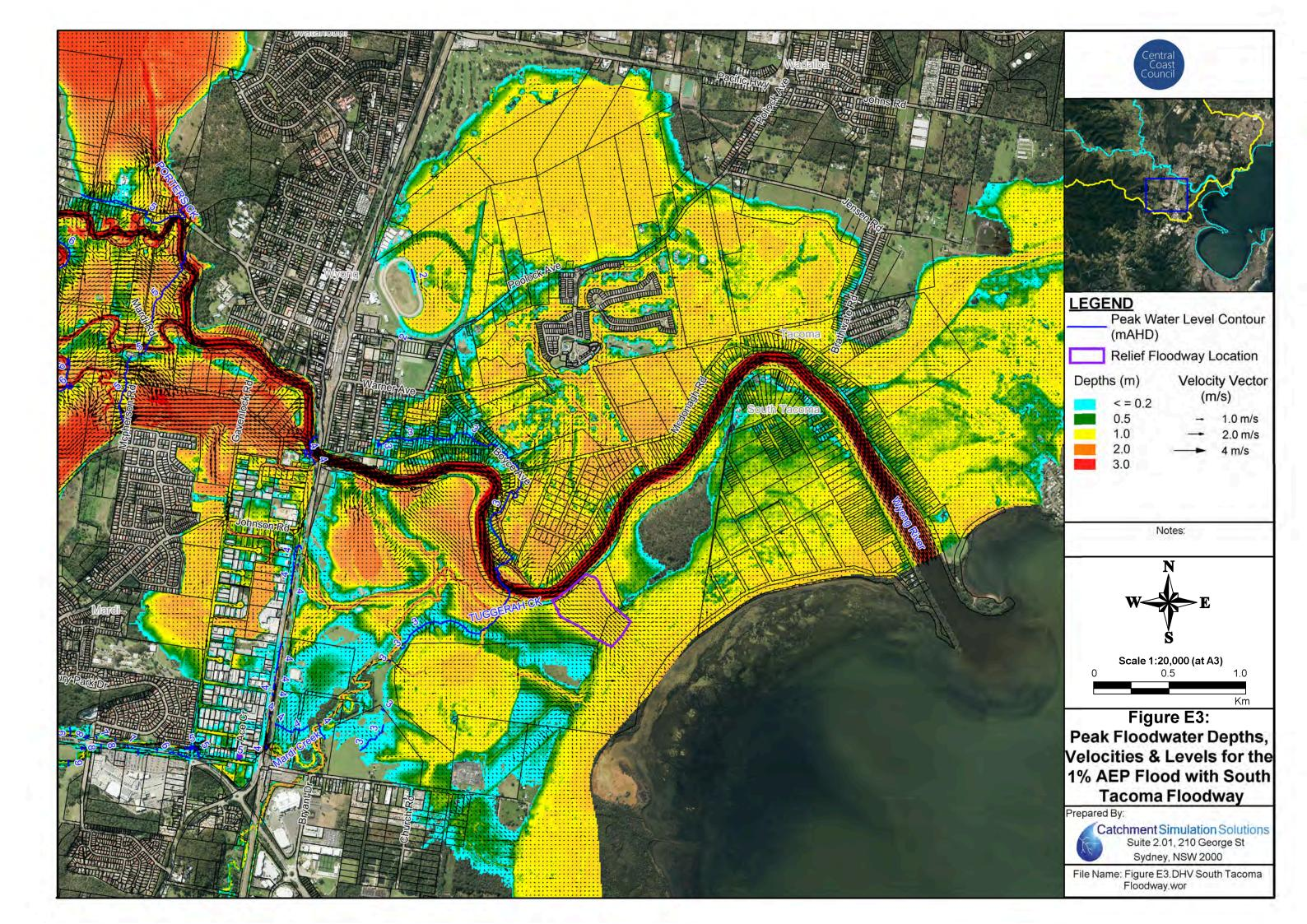


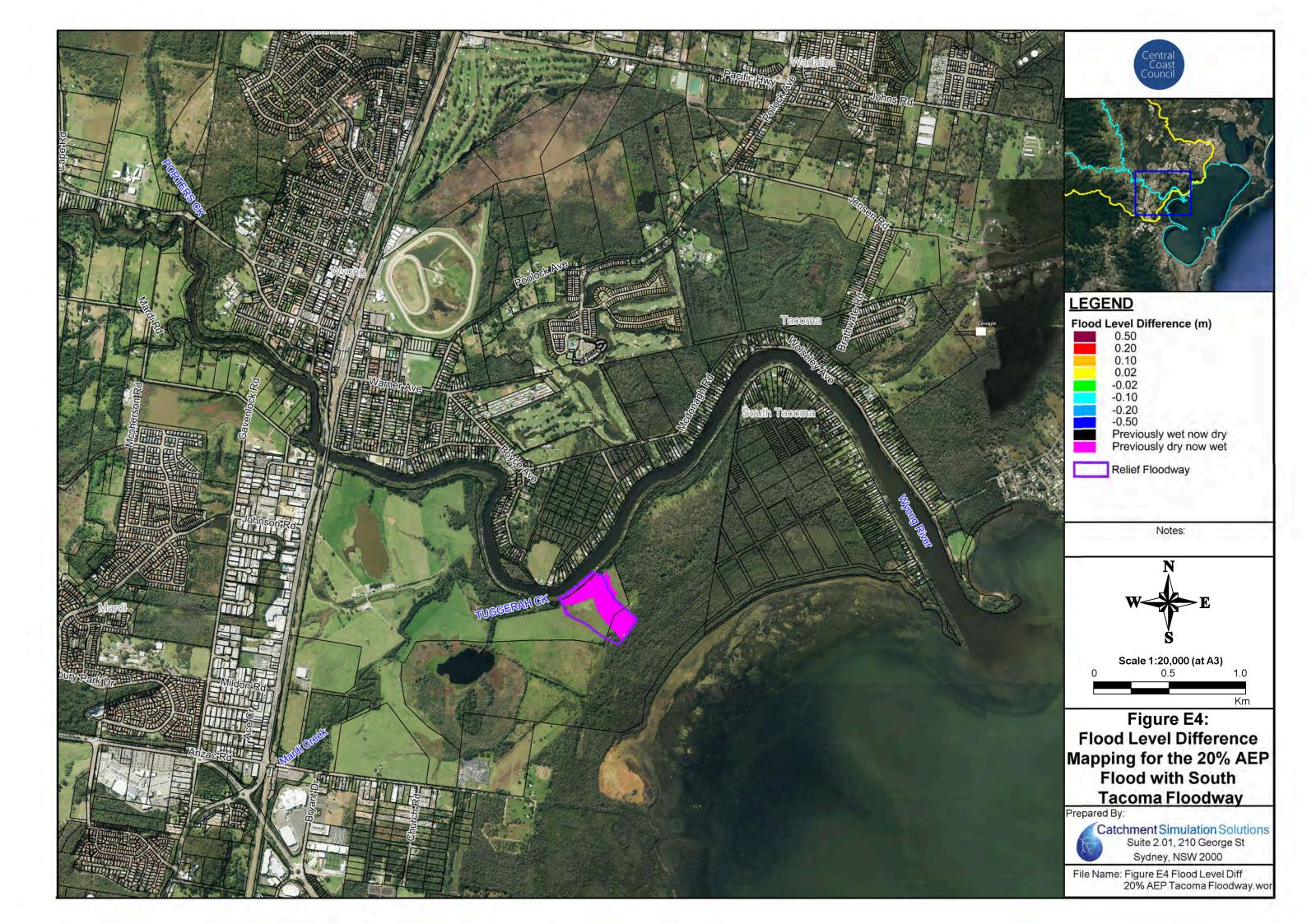
# MAP SET E

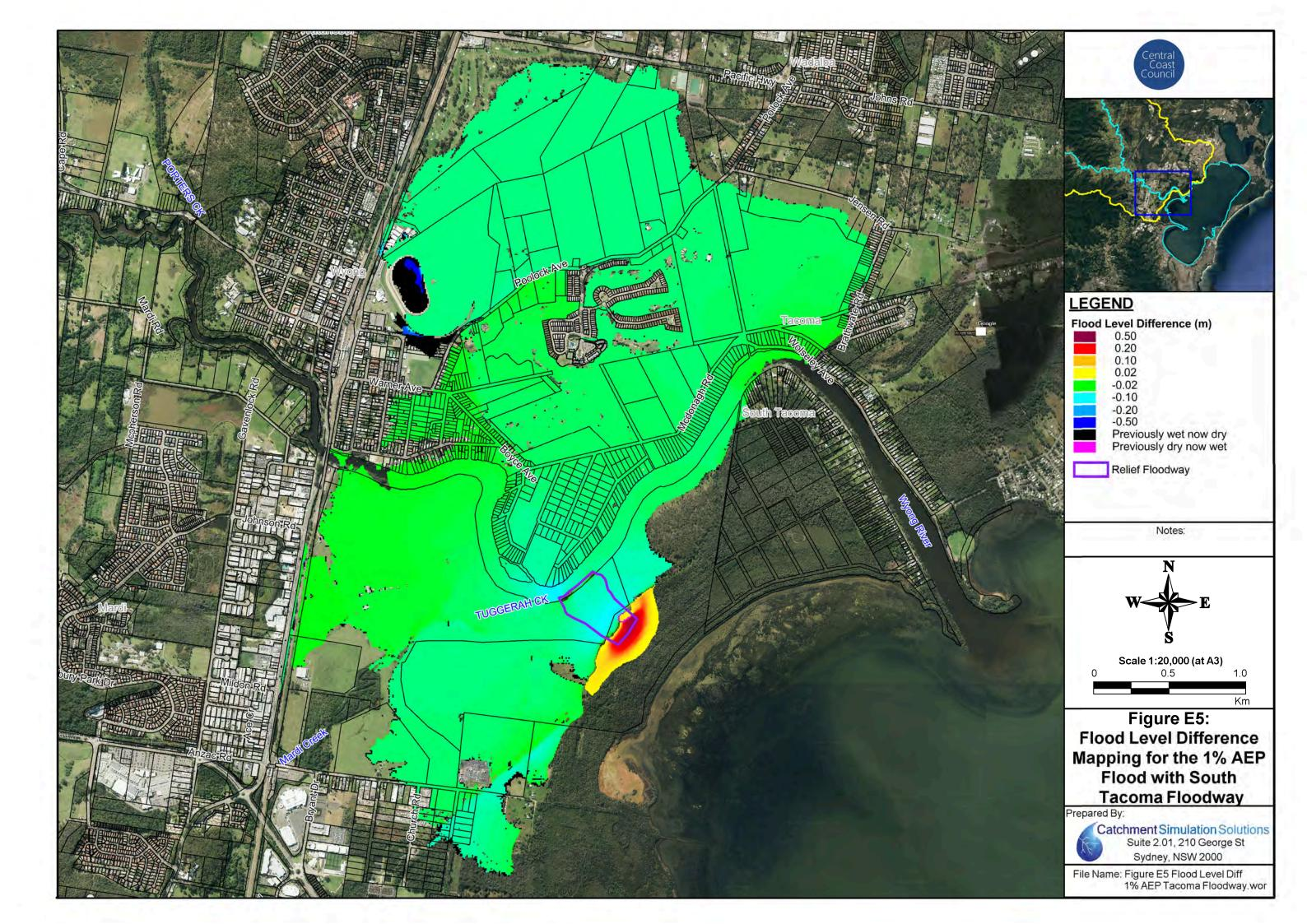
SOUTH TACOMA RELIEF FLOODWAY





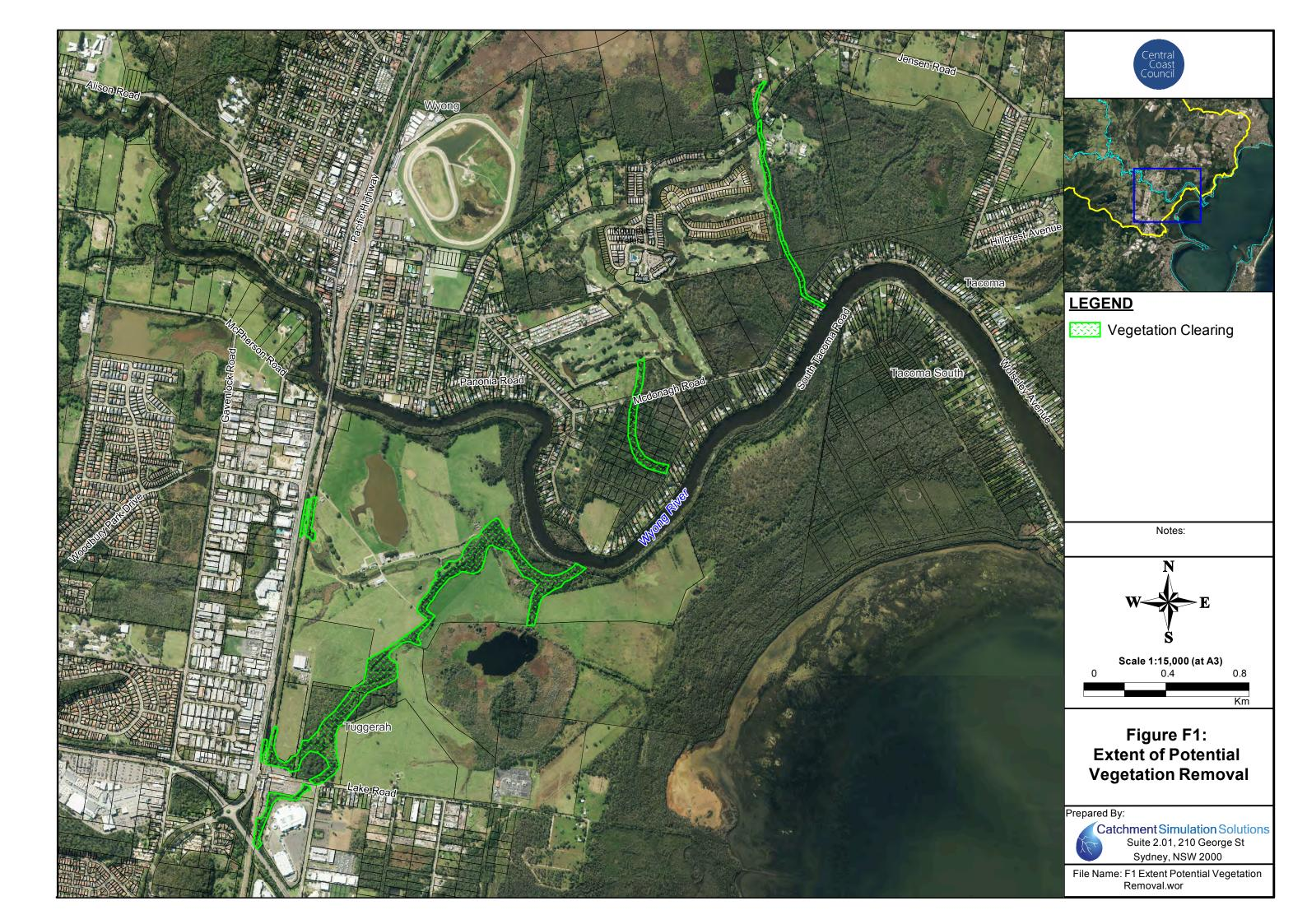


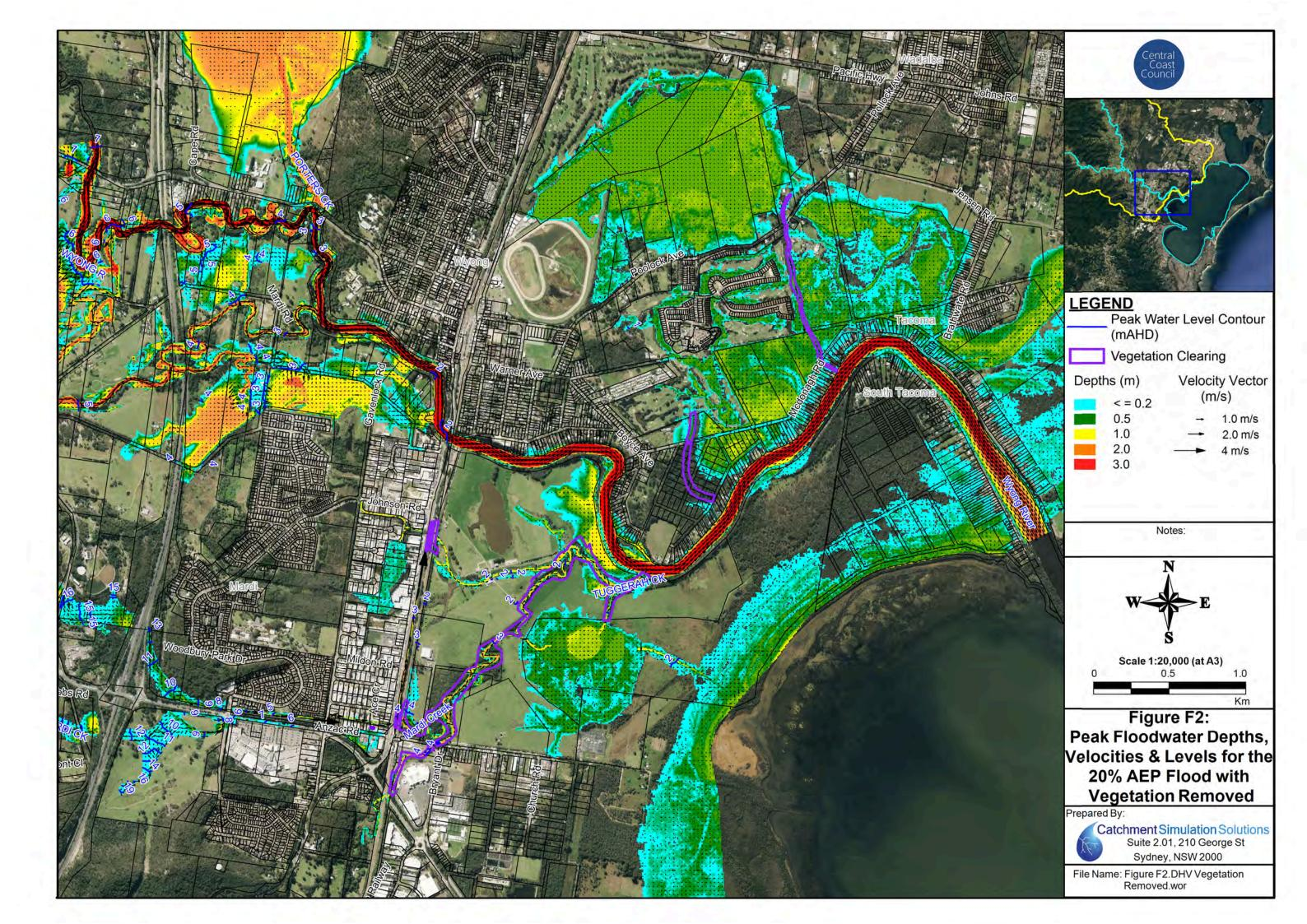


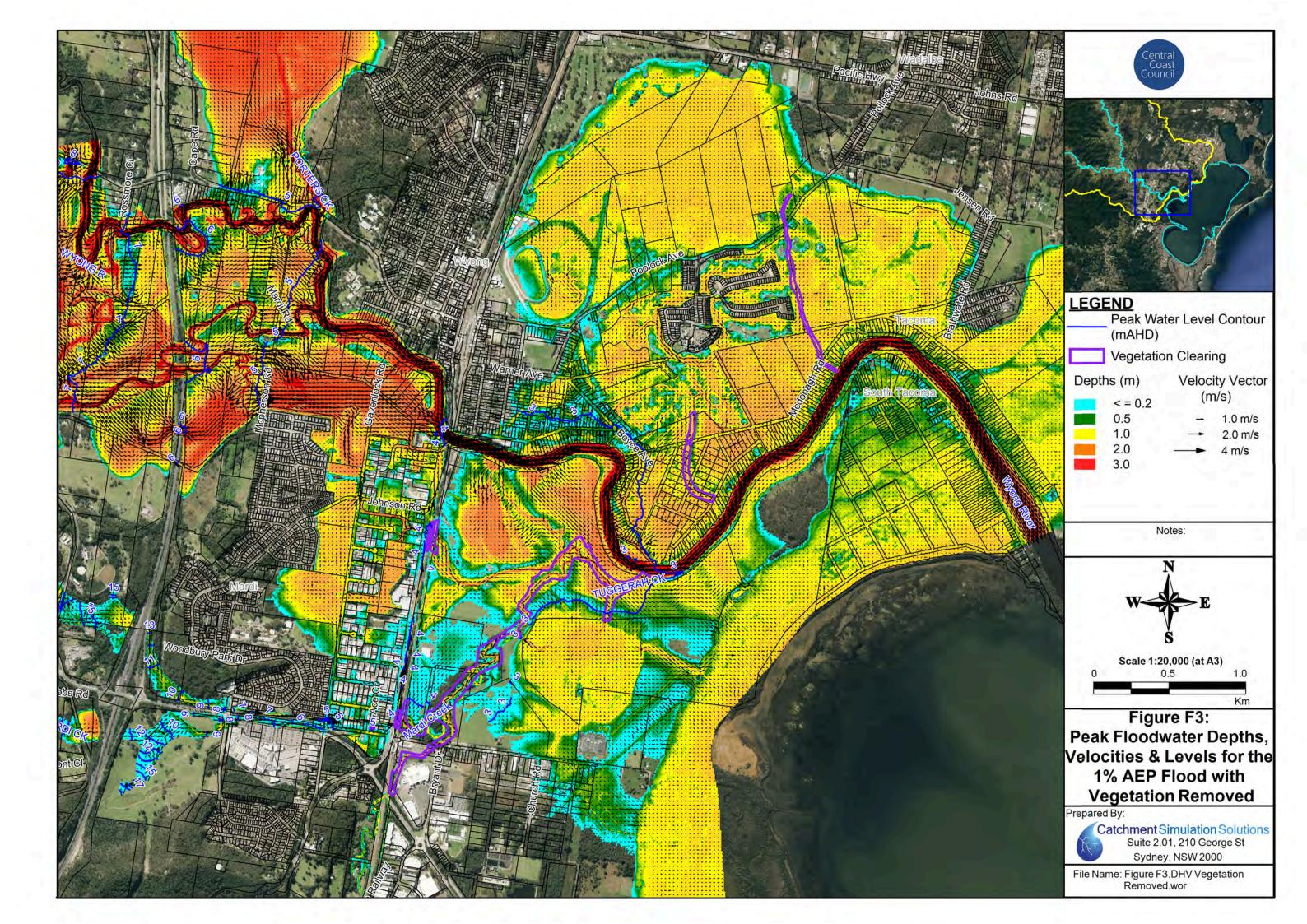


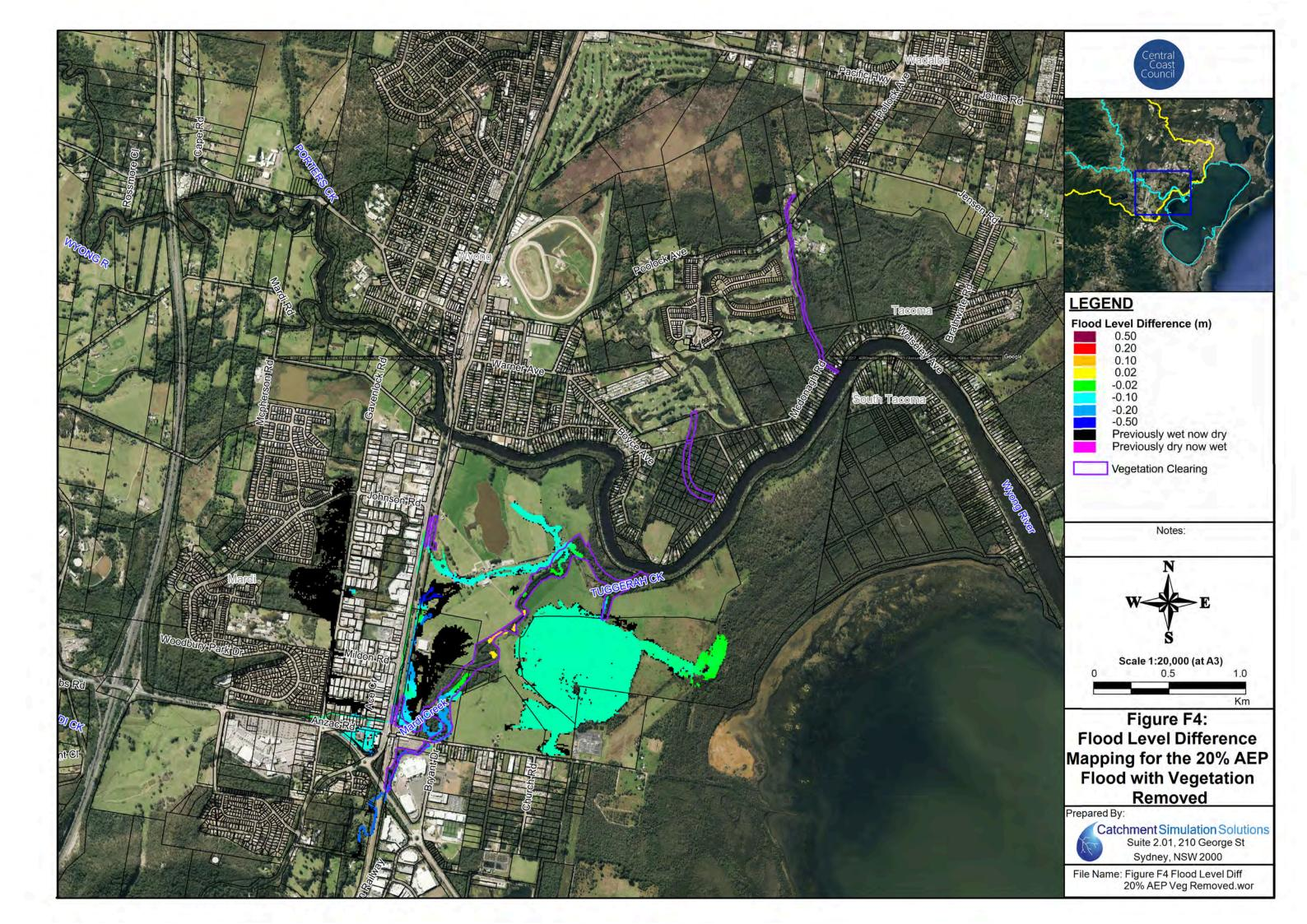
# MAP SET F

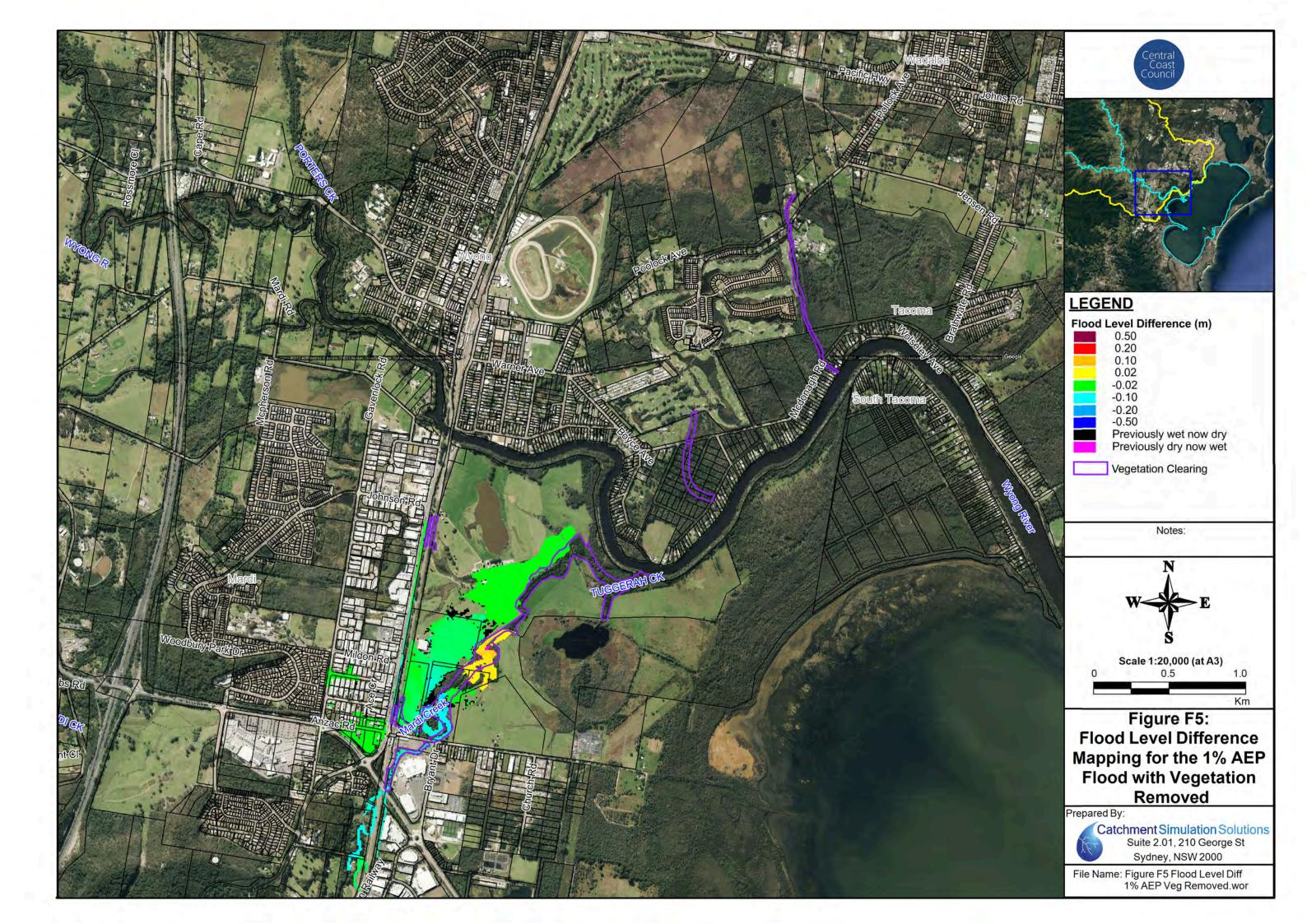
VEGETATION REMOVAL ACROSS LOWER FLOODPLAIN





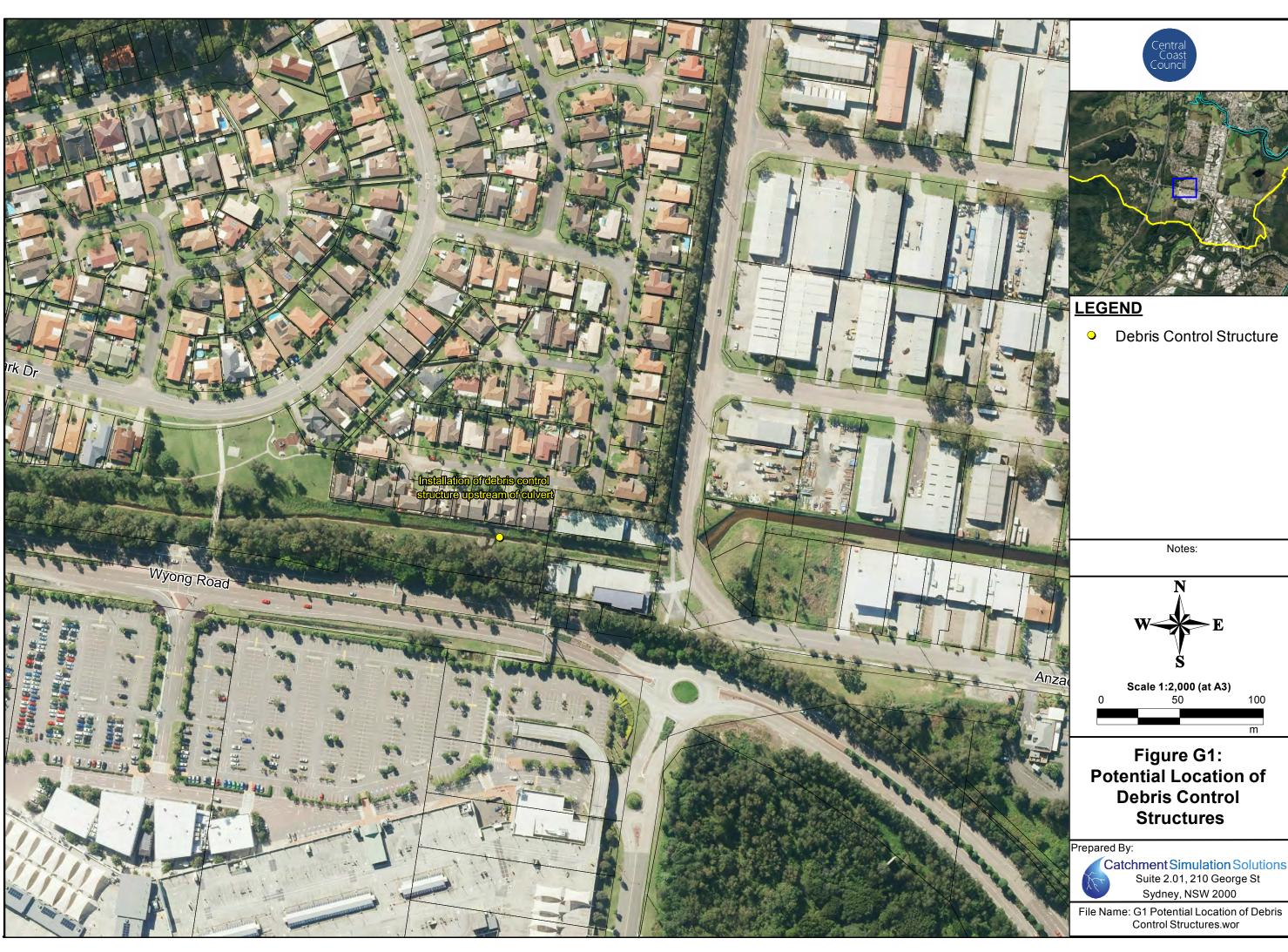


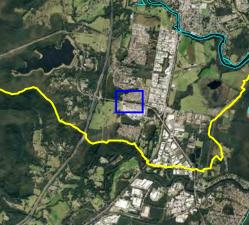


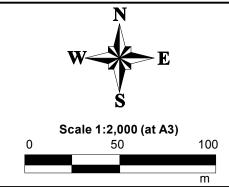




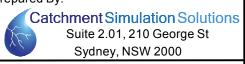
Mardi Creek Debris Control Structures

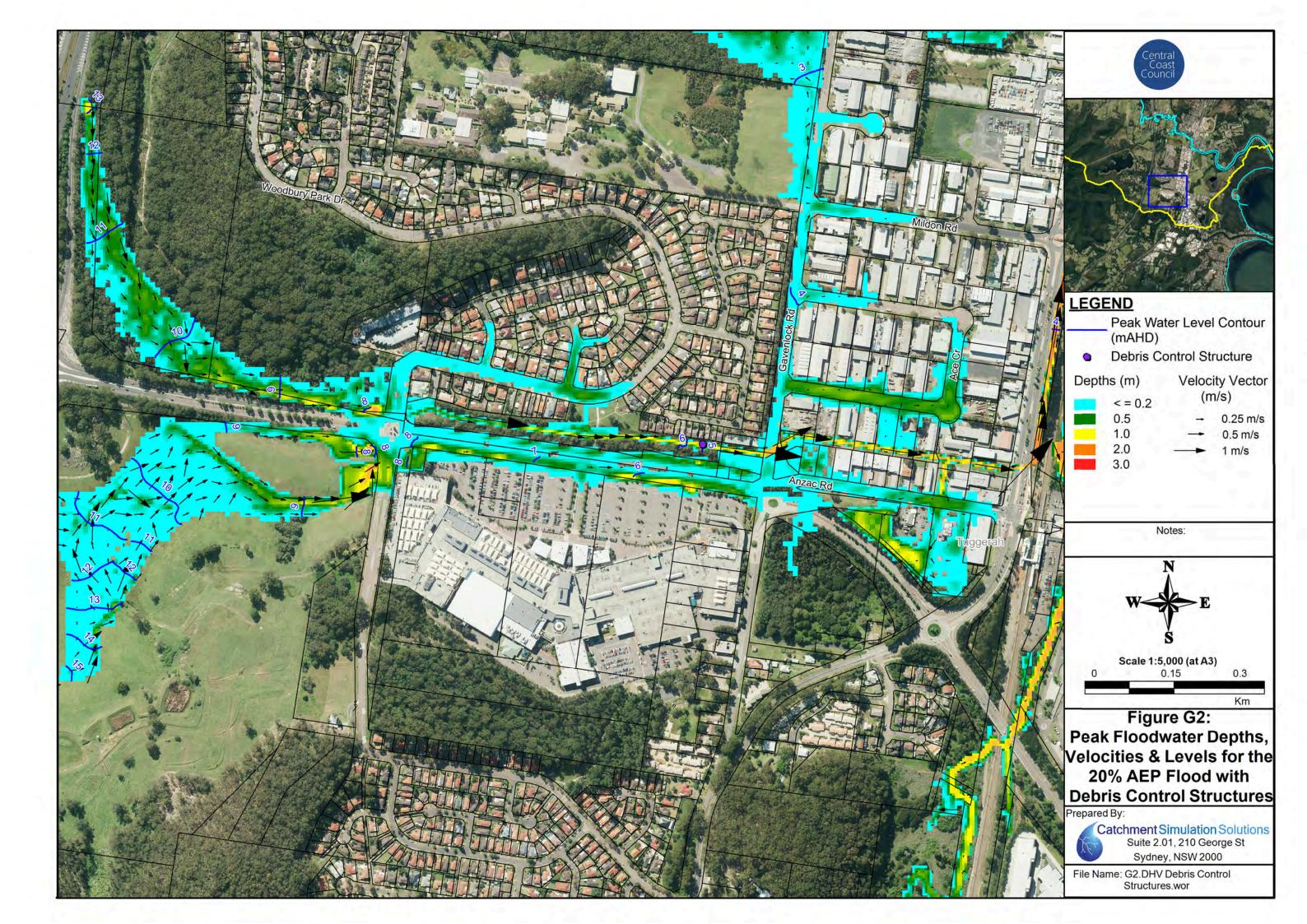


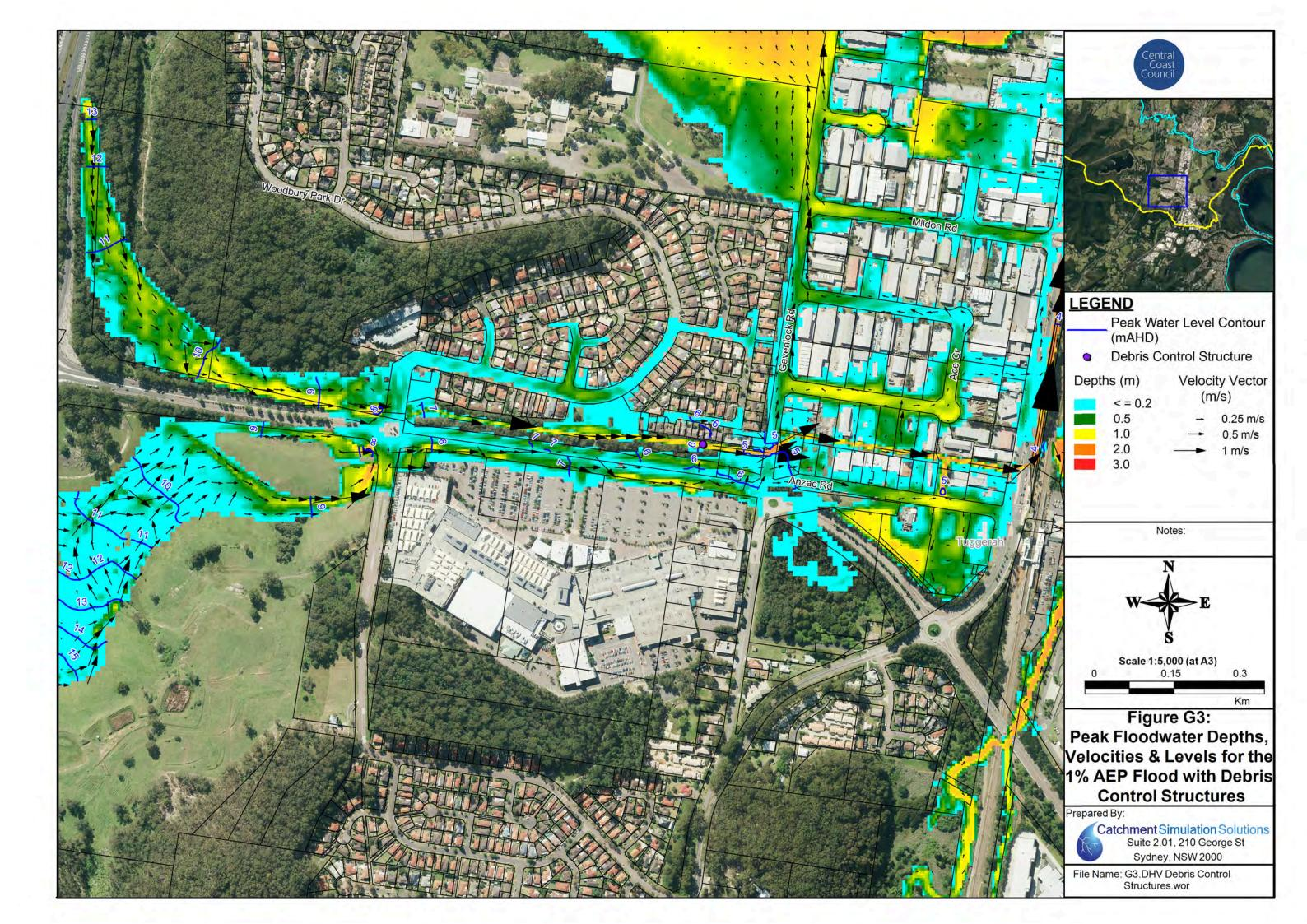


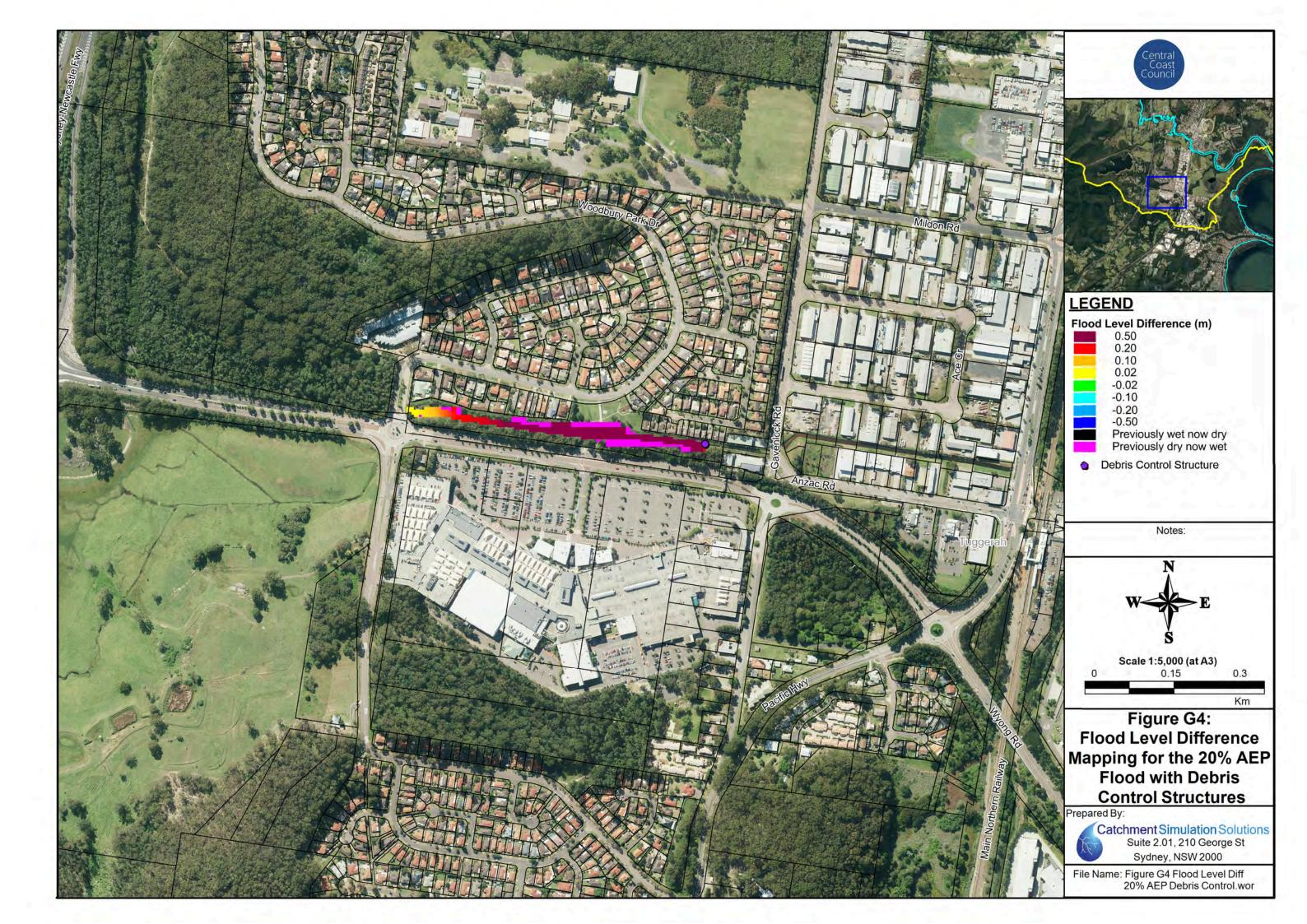


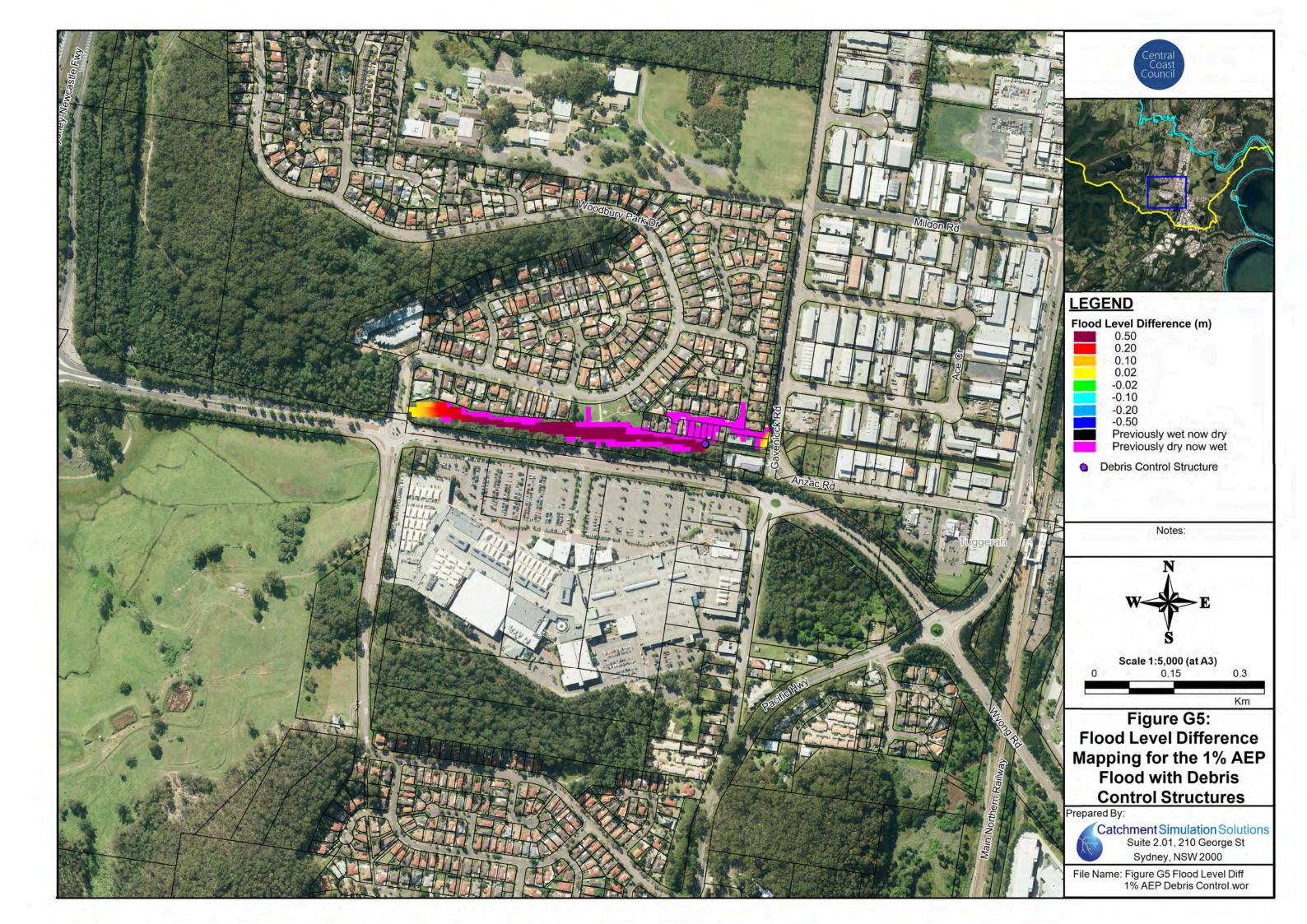
# **Potential Location of**





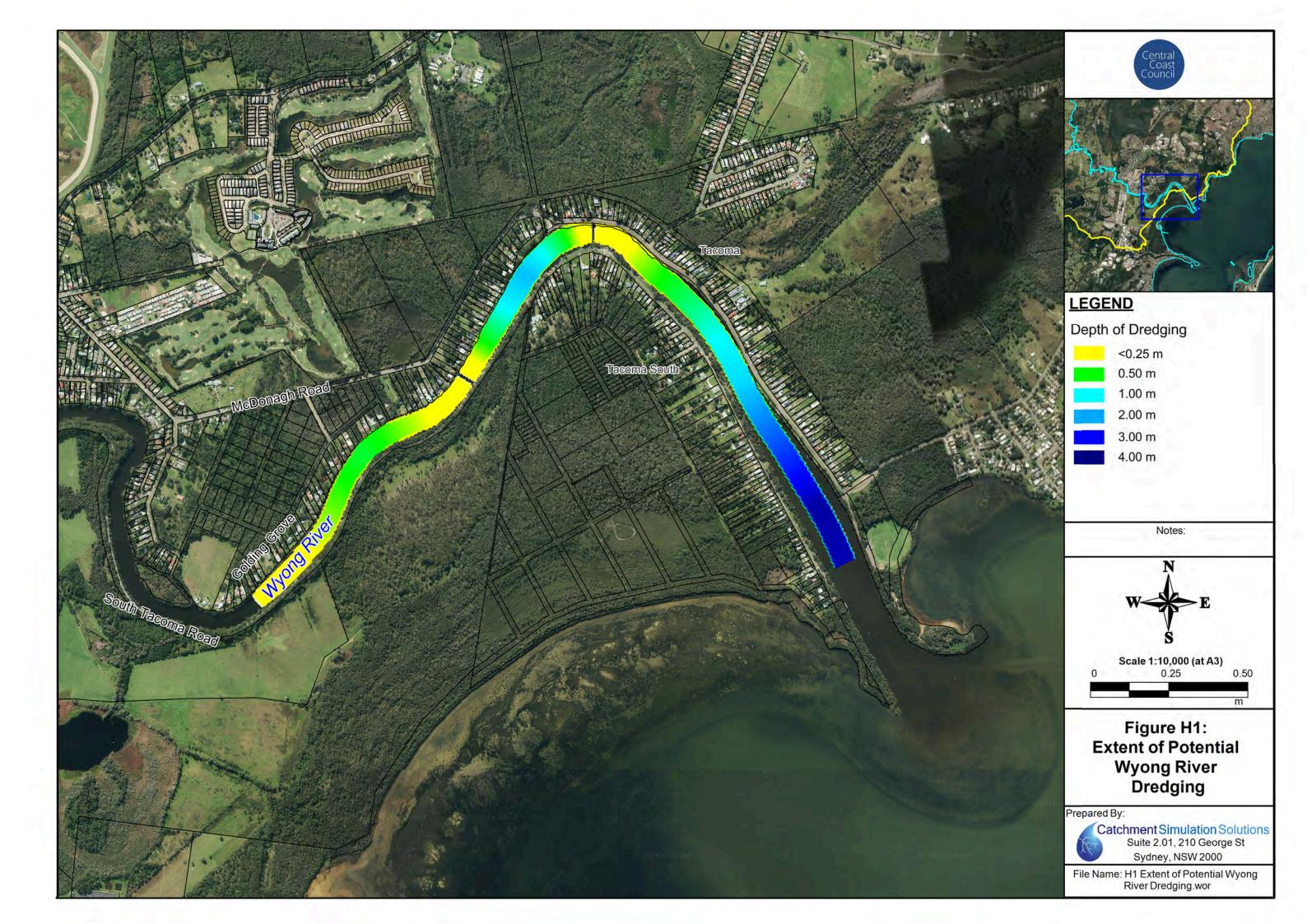


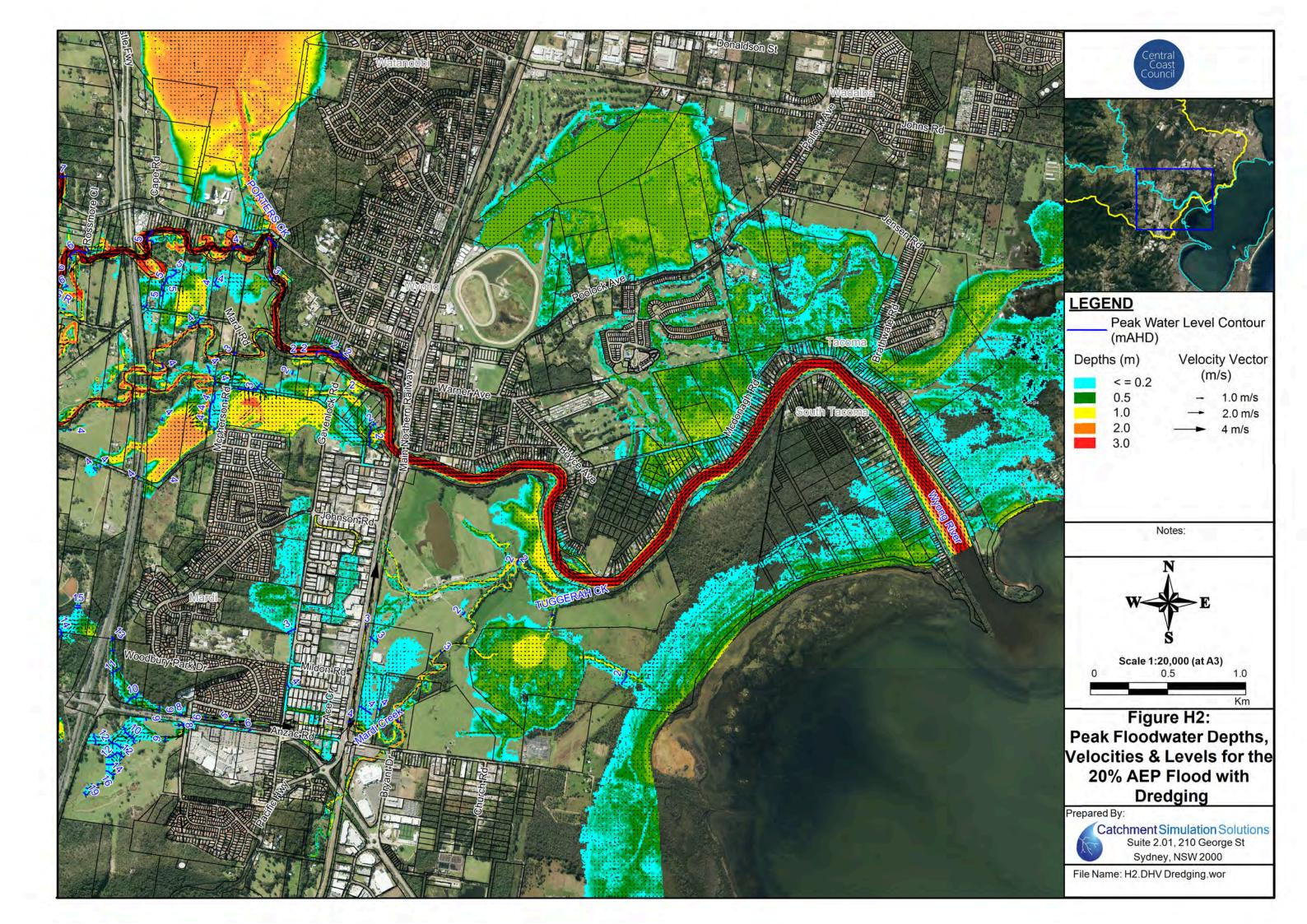


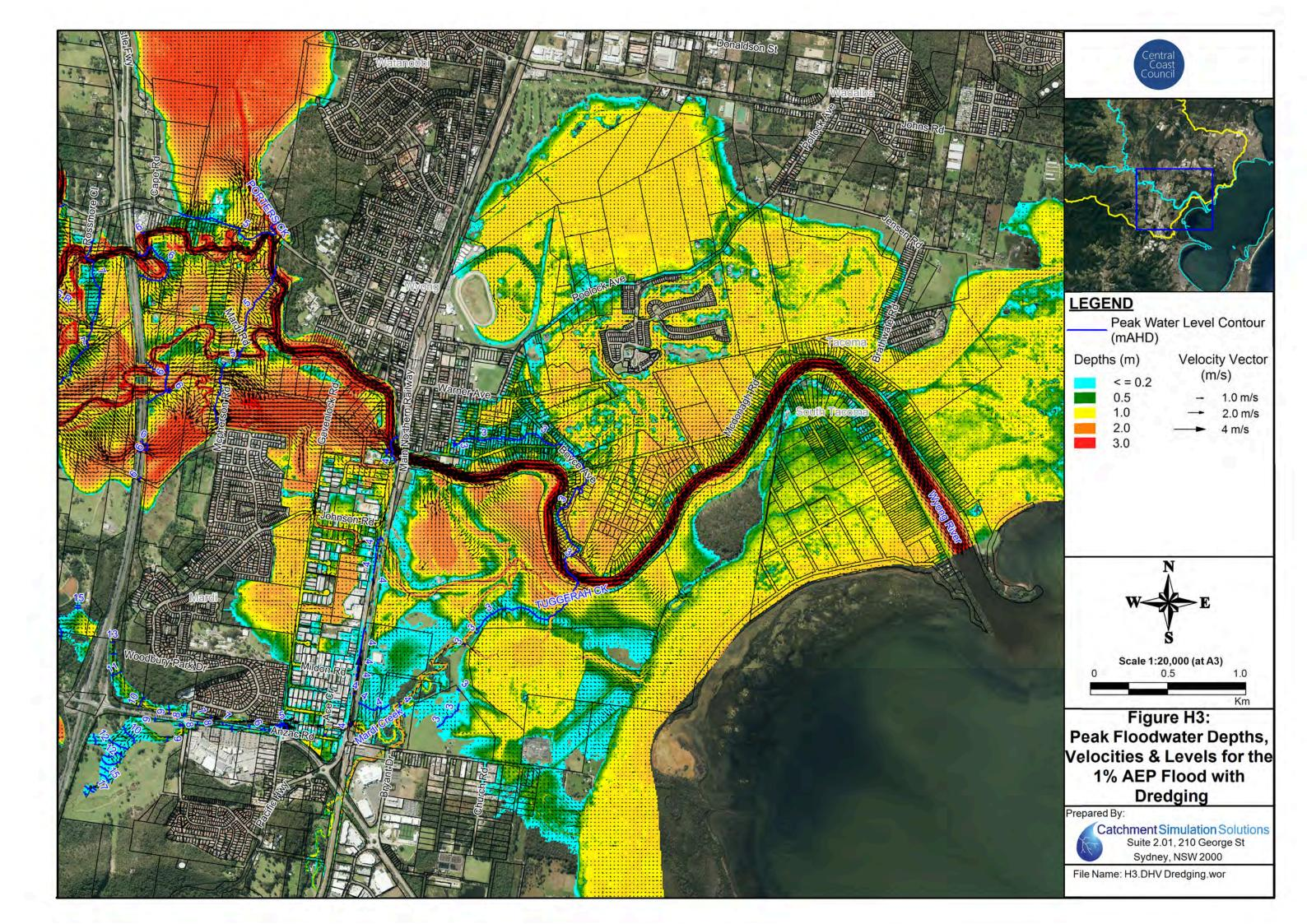


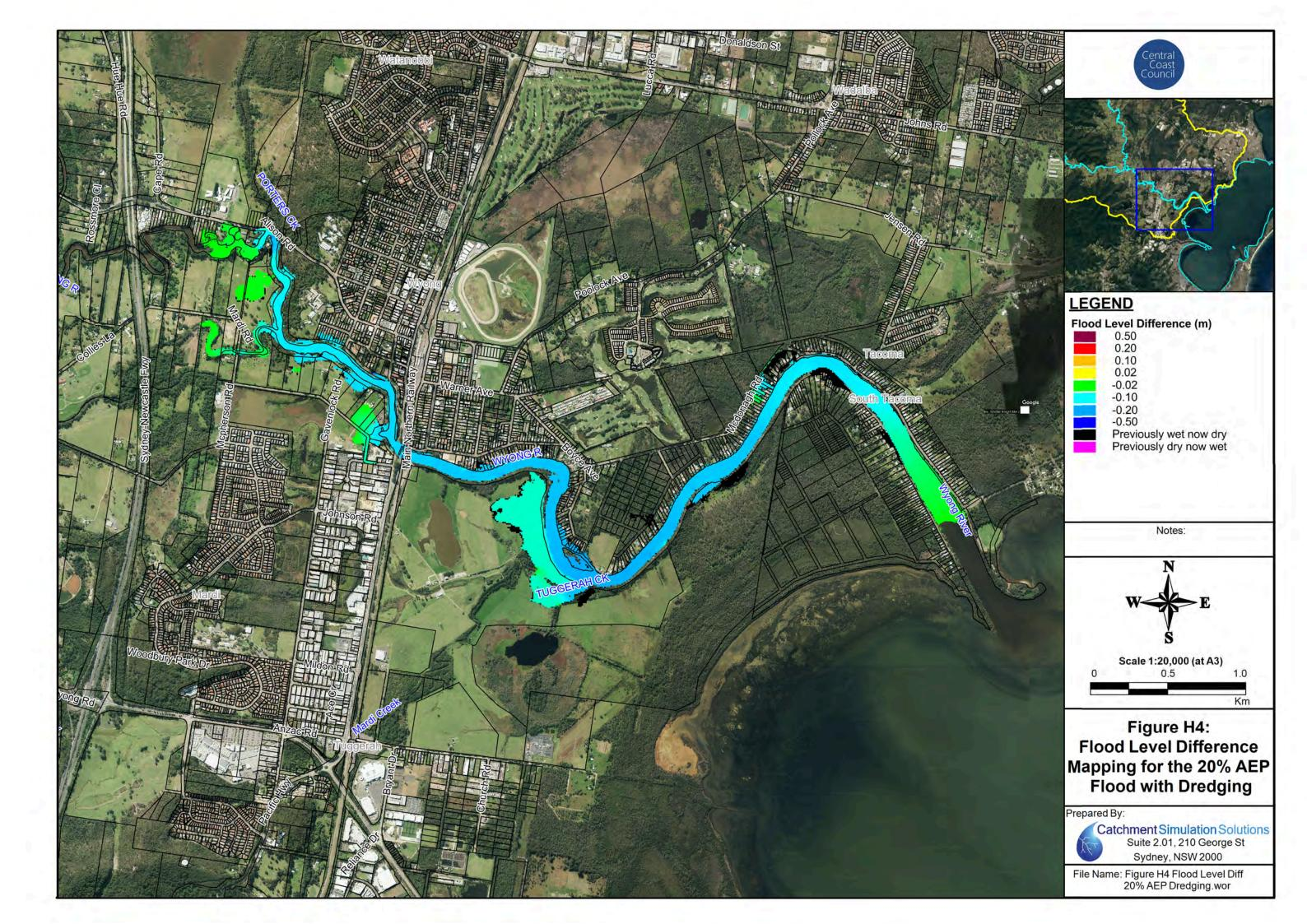
## MAP SET H

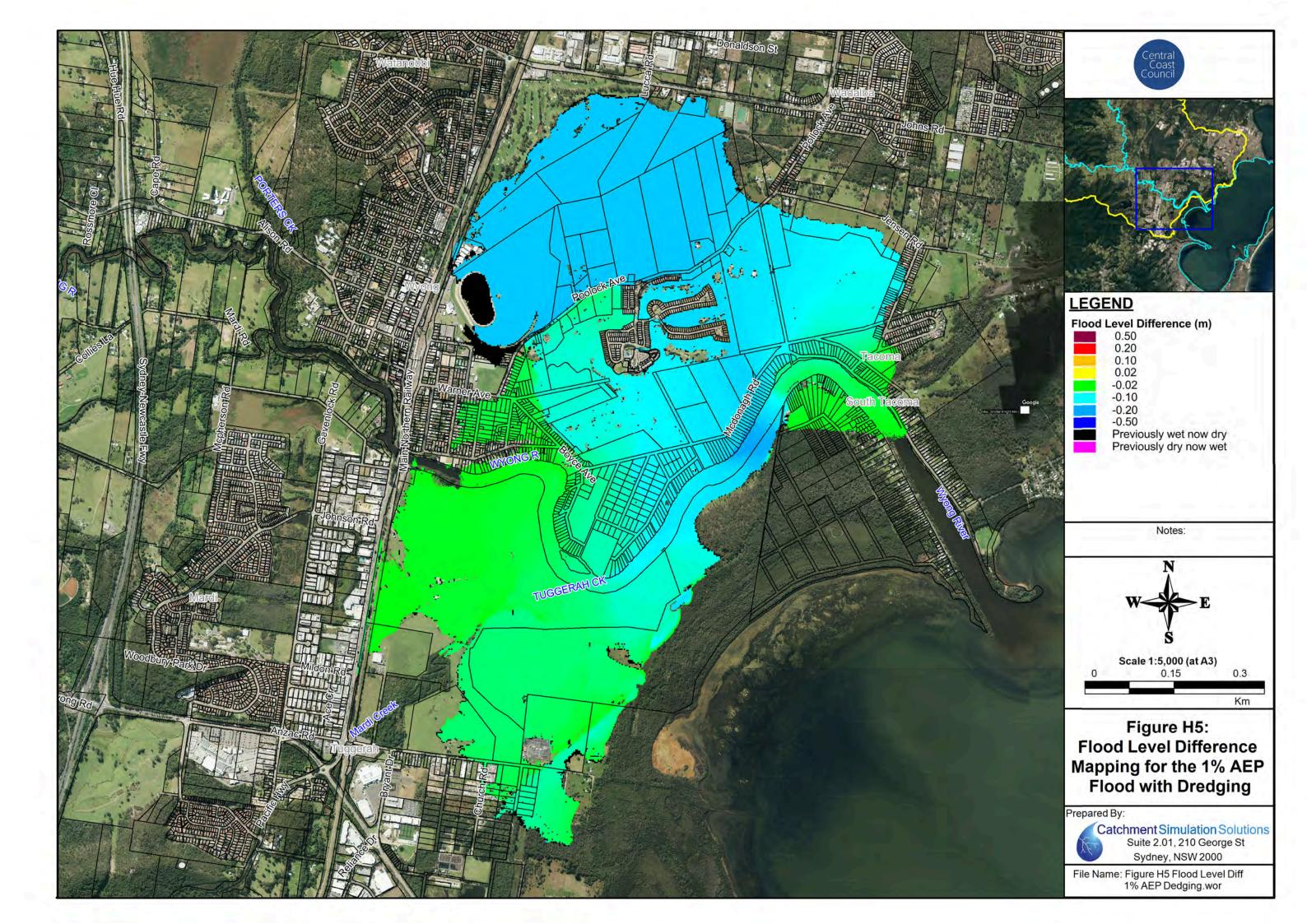
Wyong River Dredging





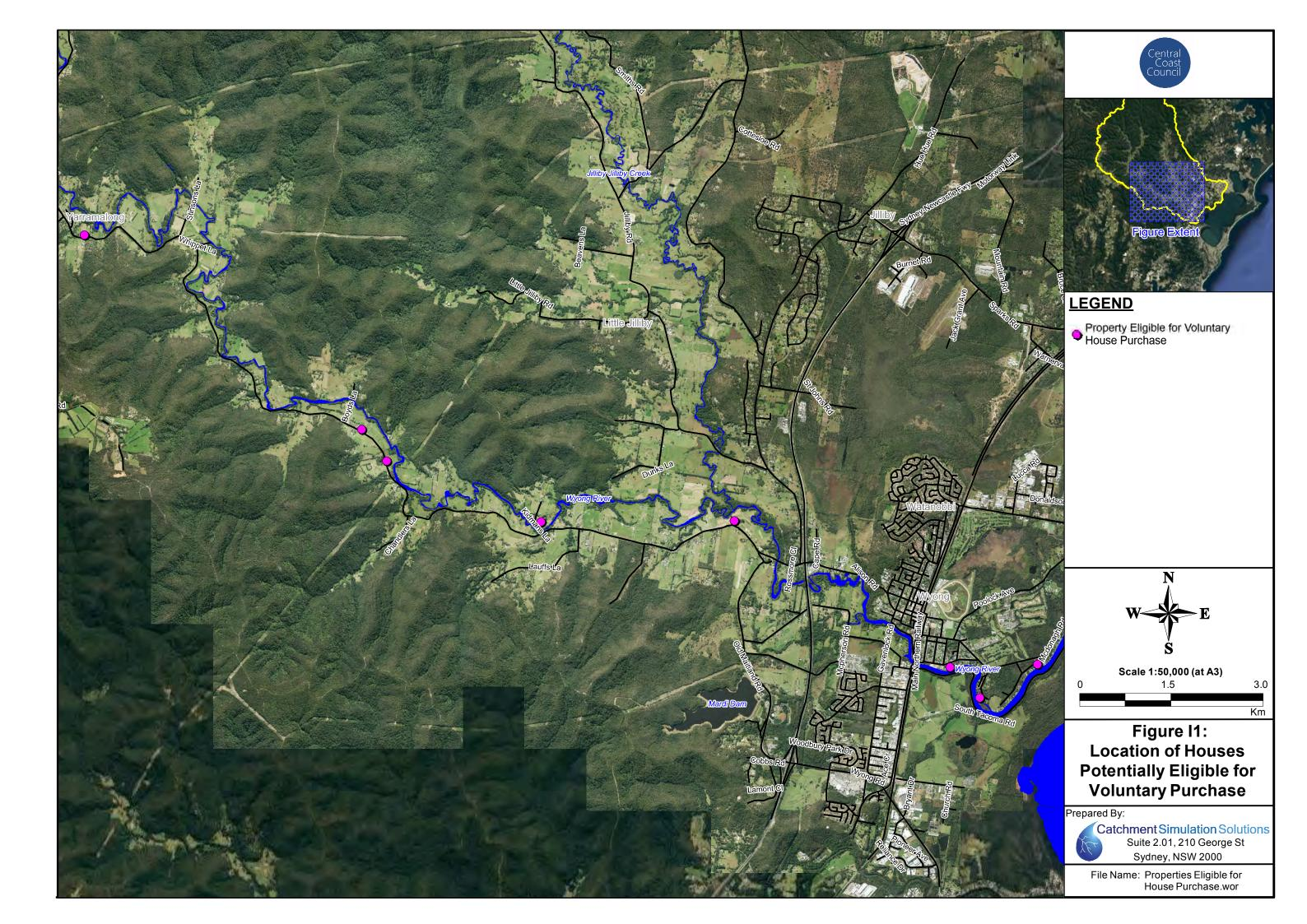


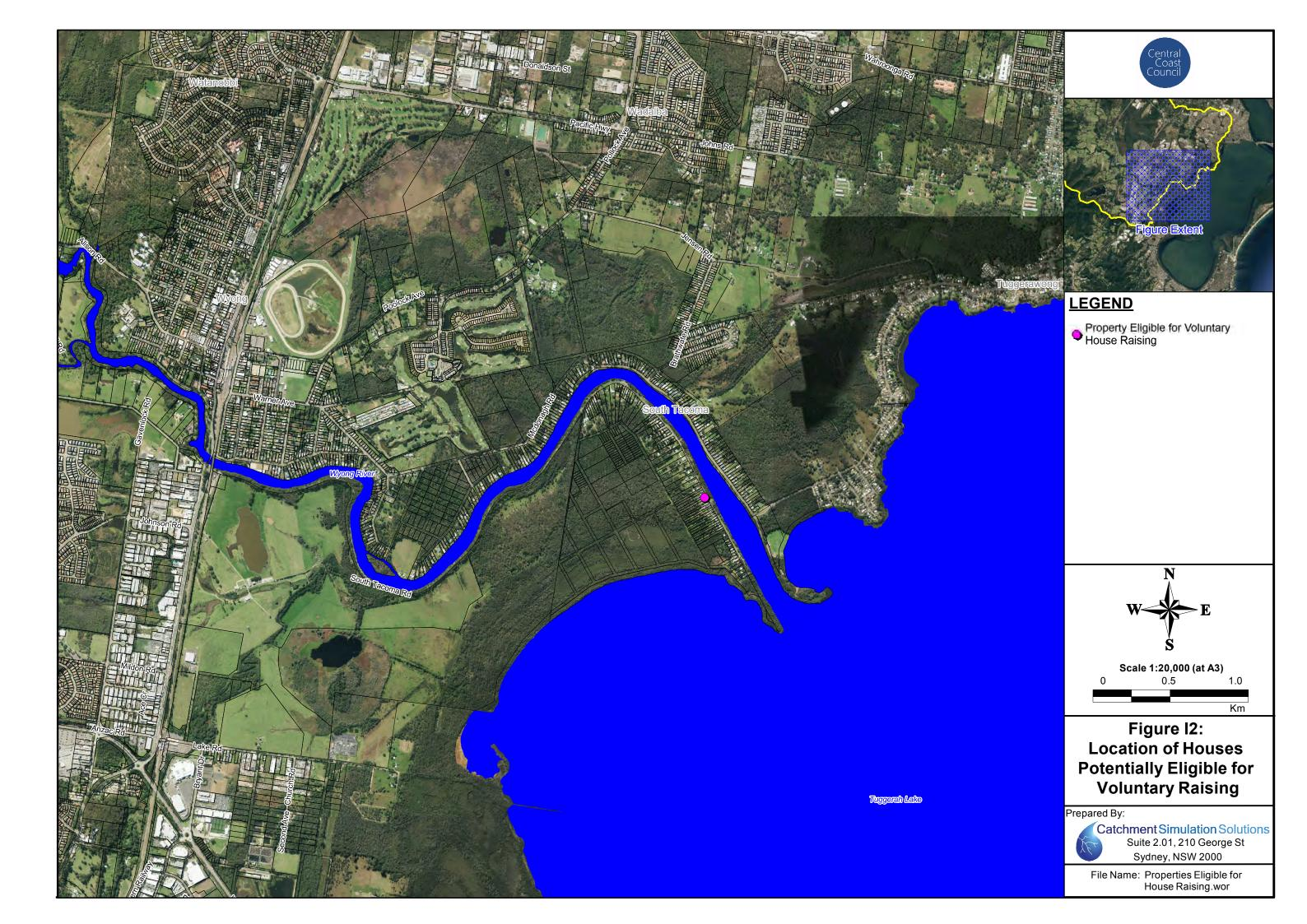


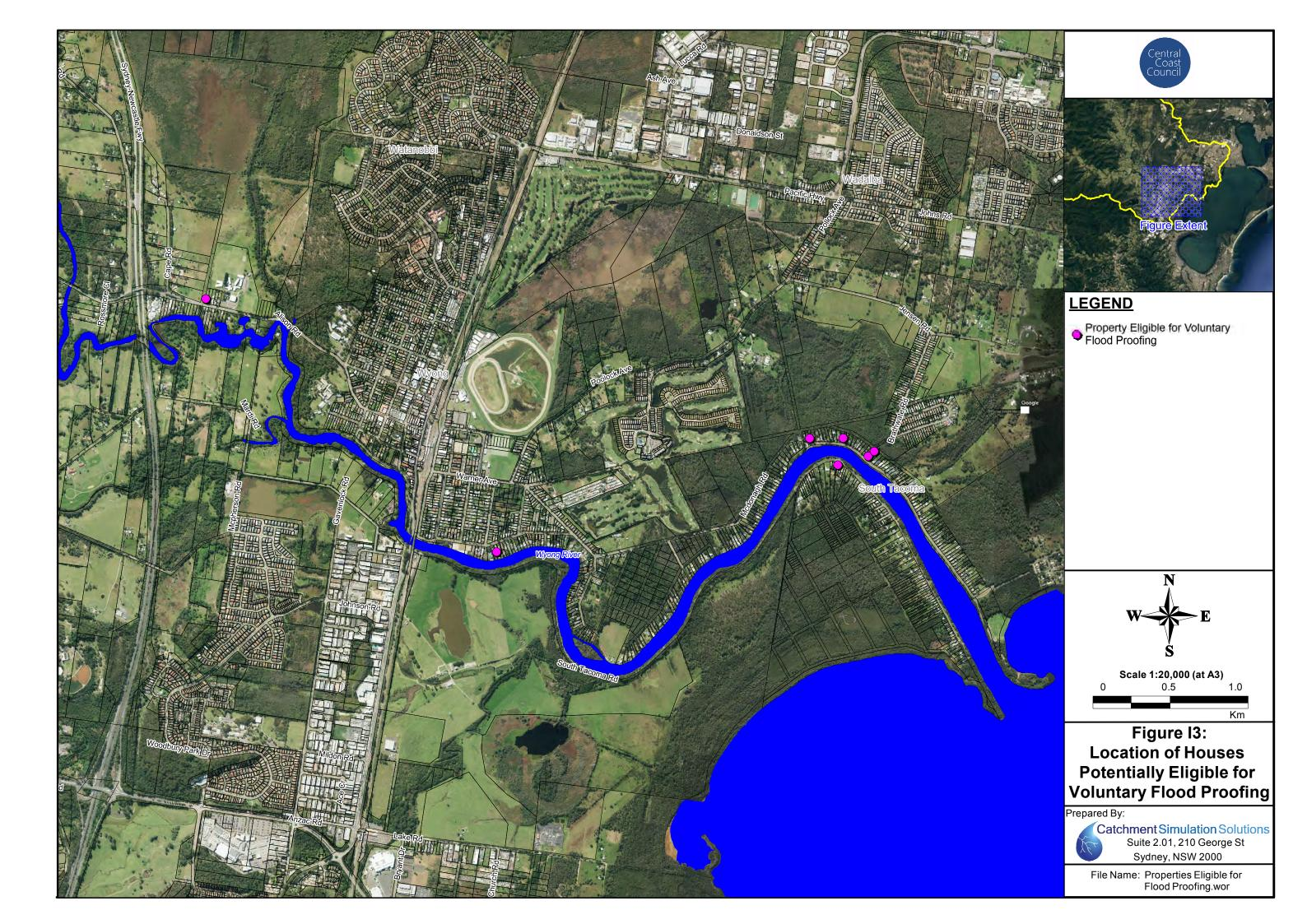


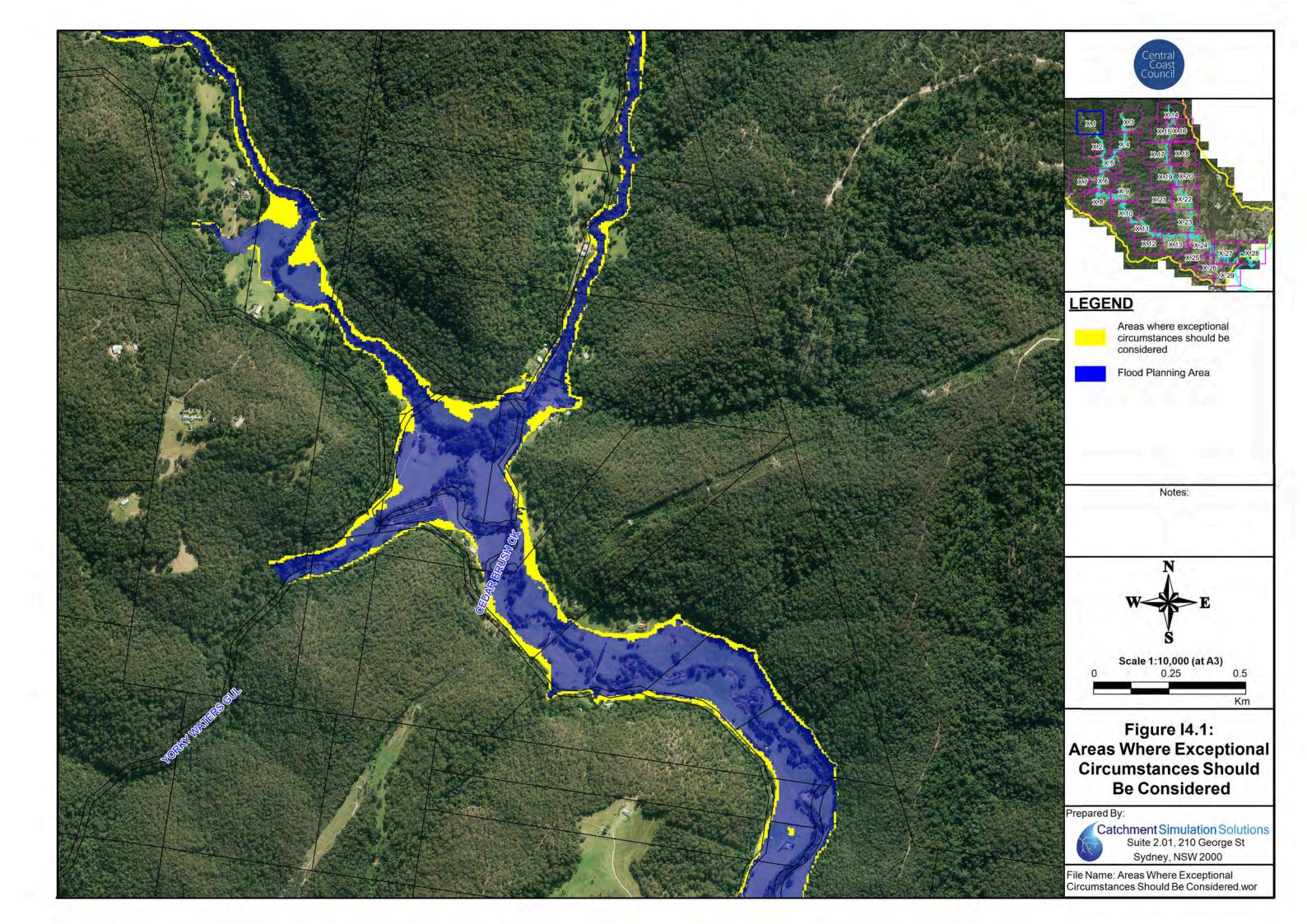
## MAP SET I

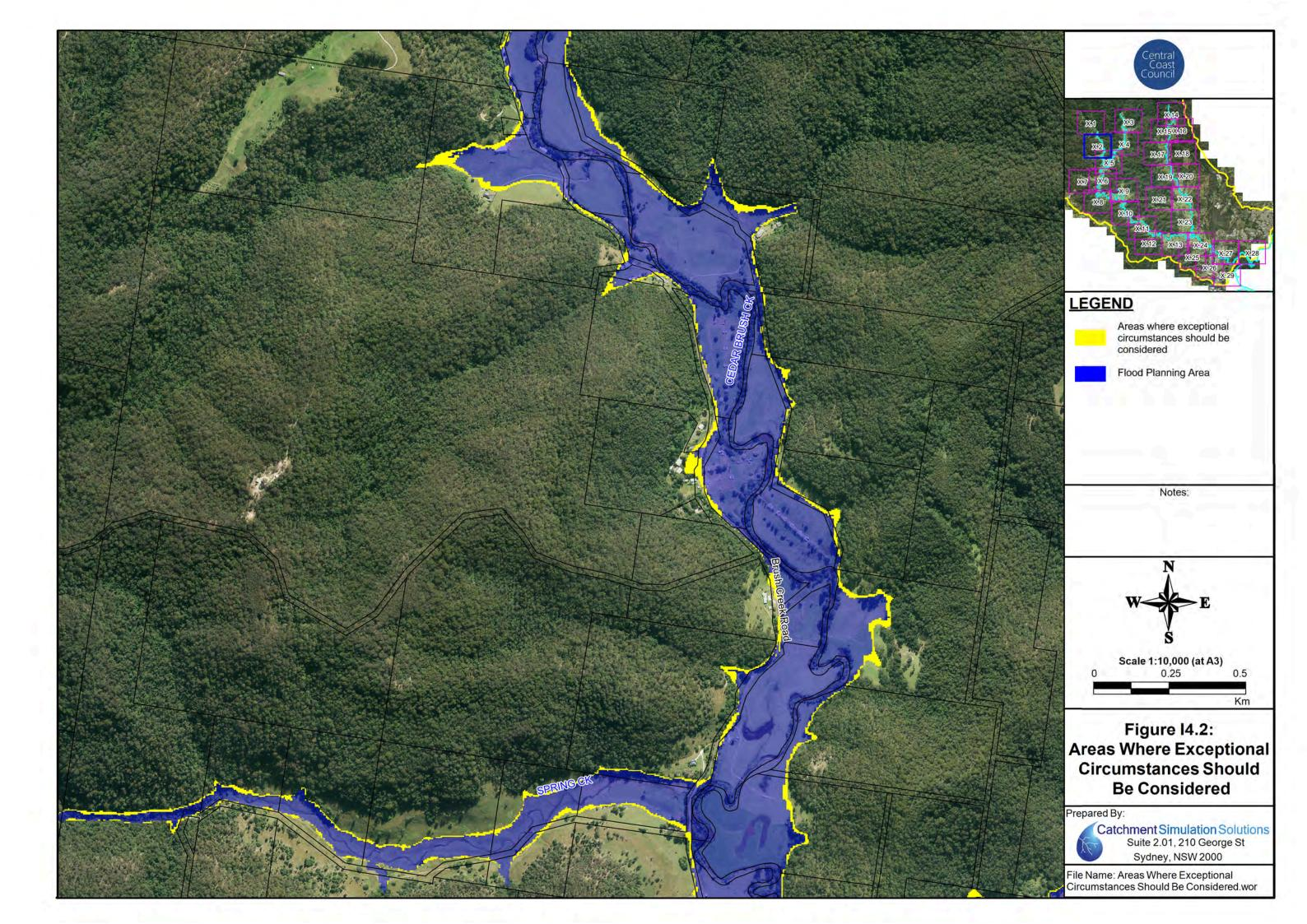
Property Modification Options

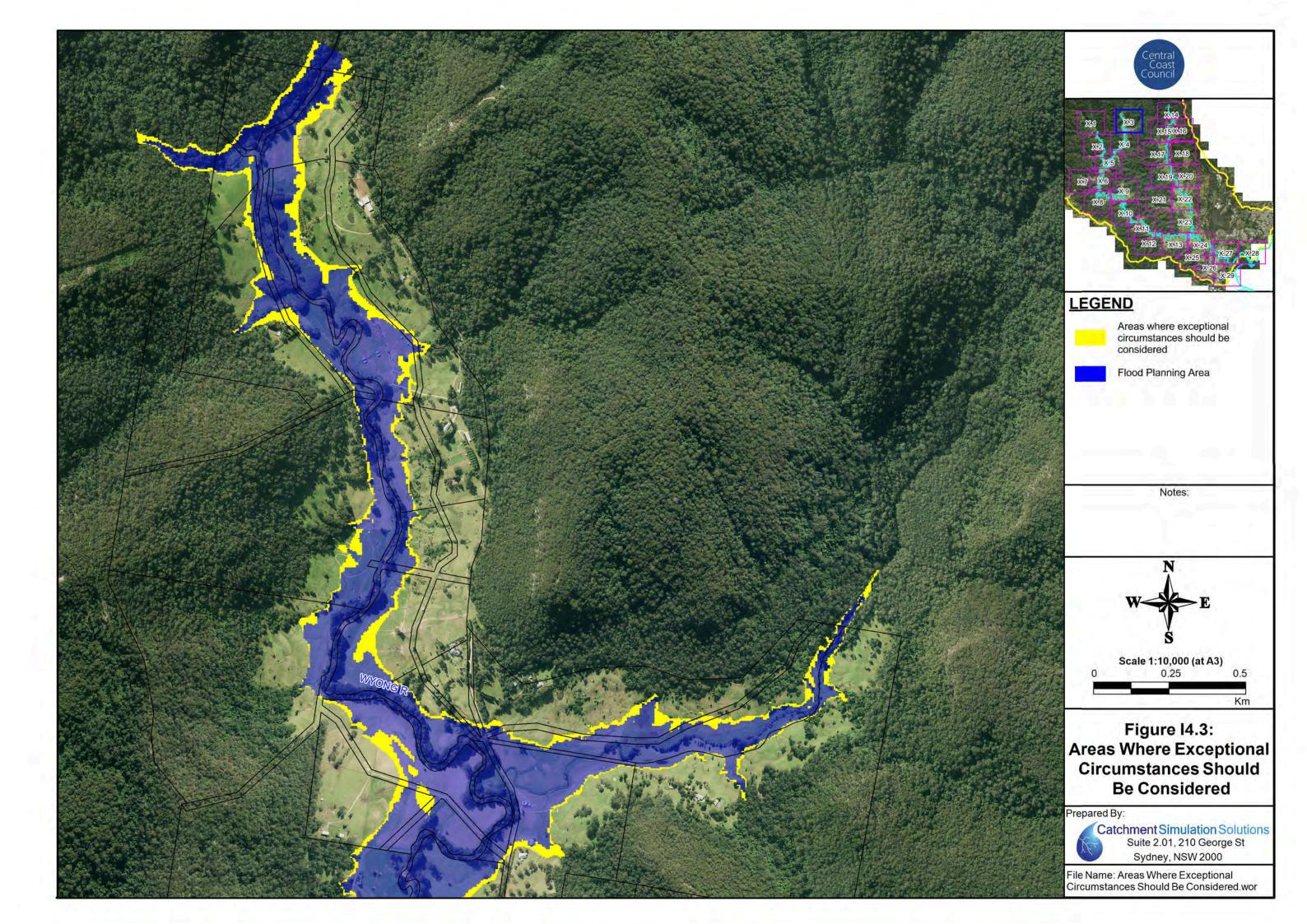


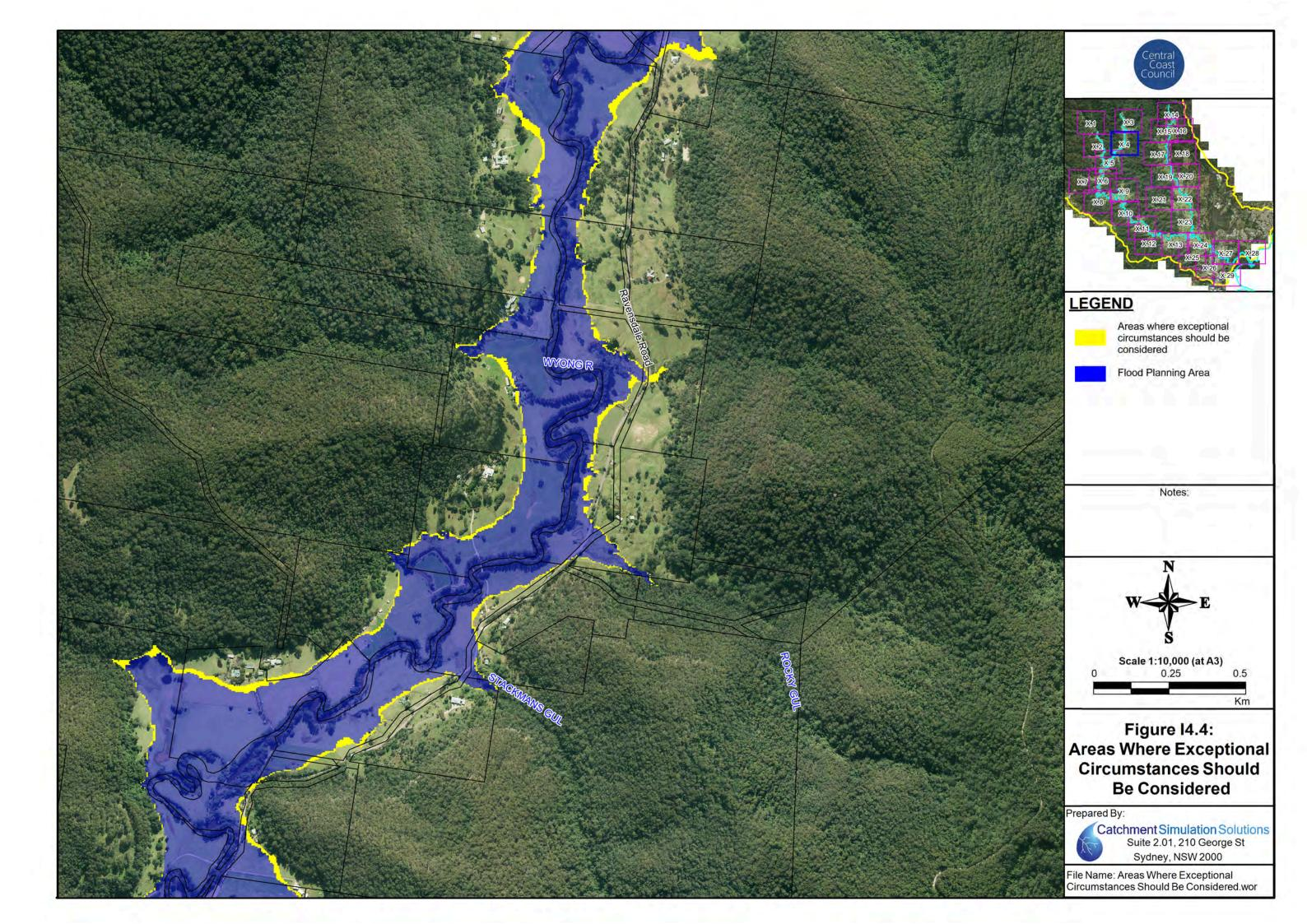


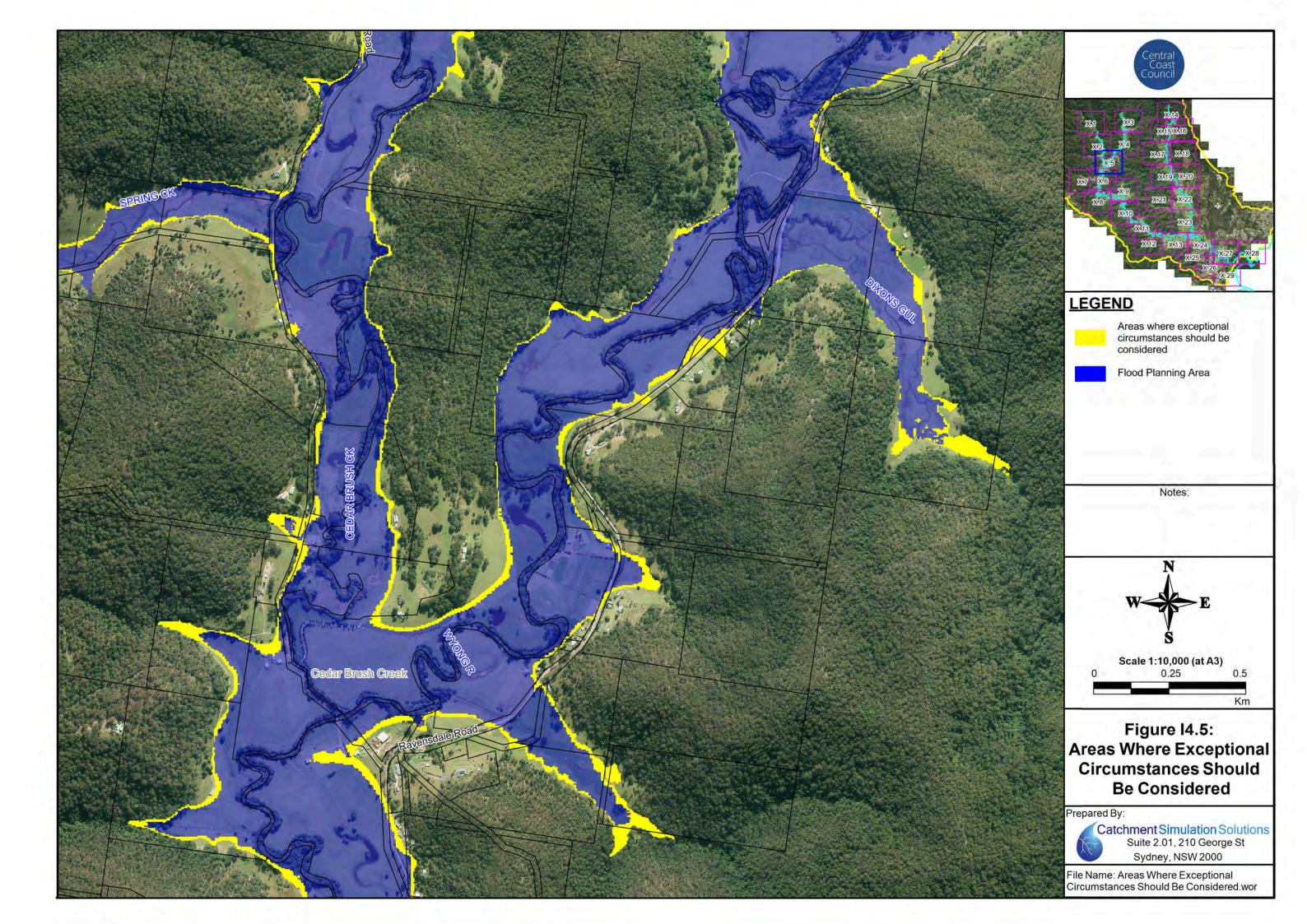


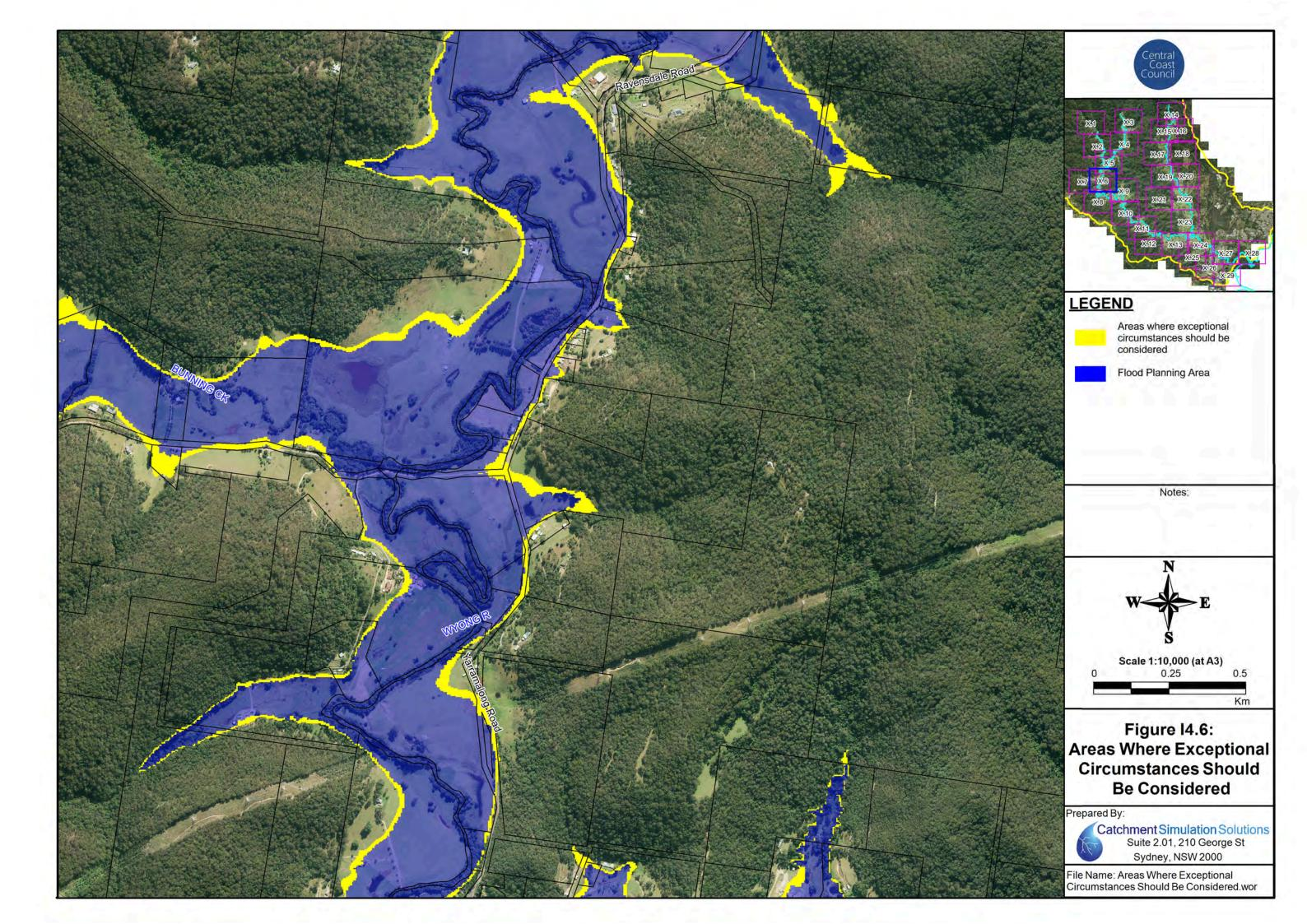


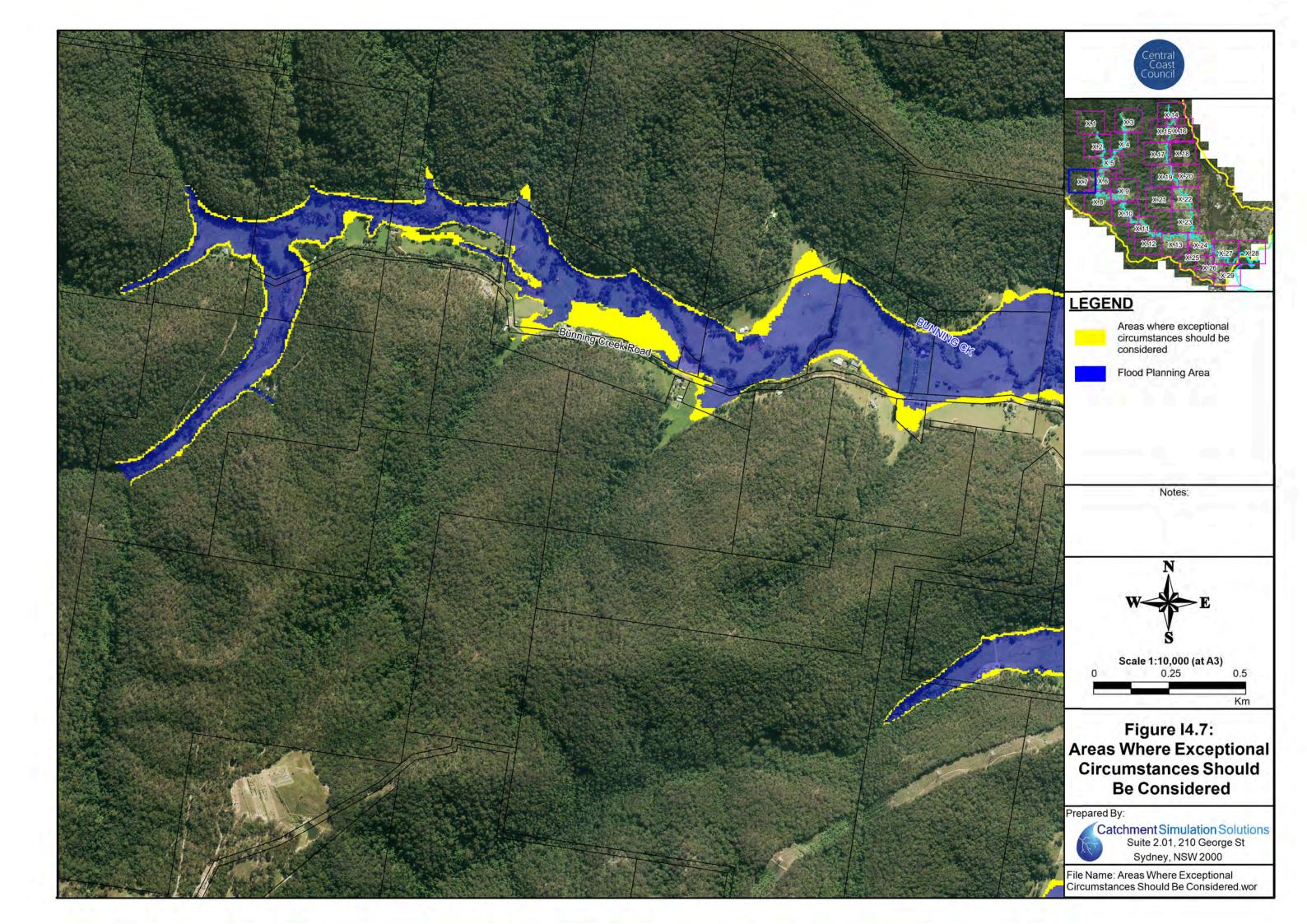


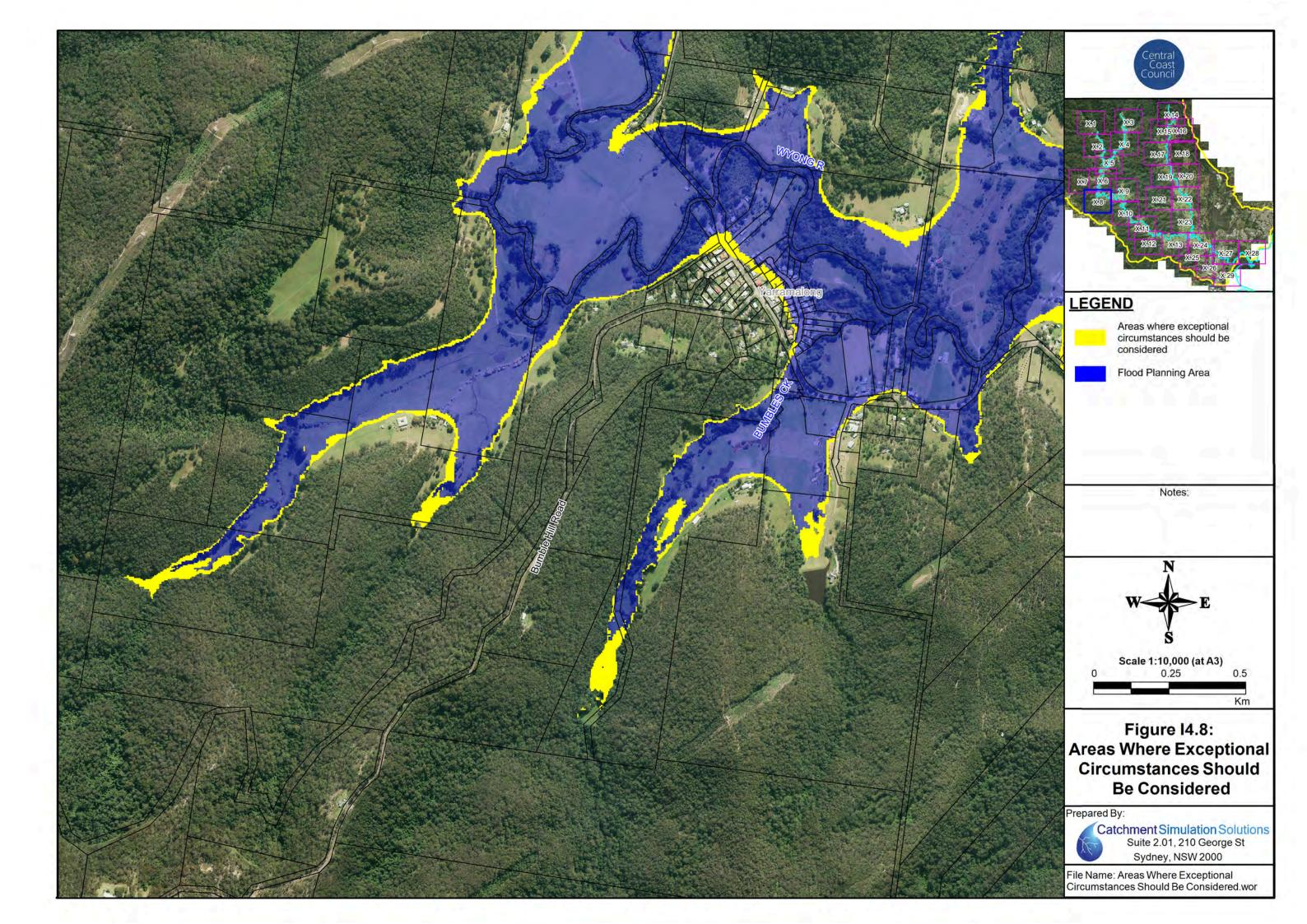


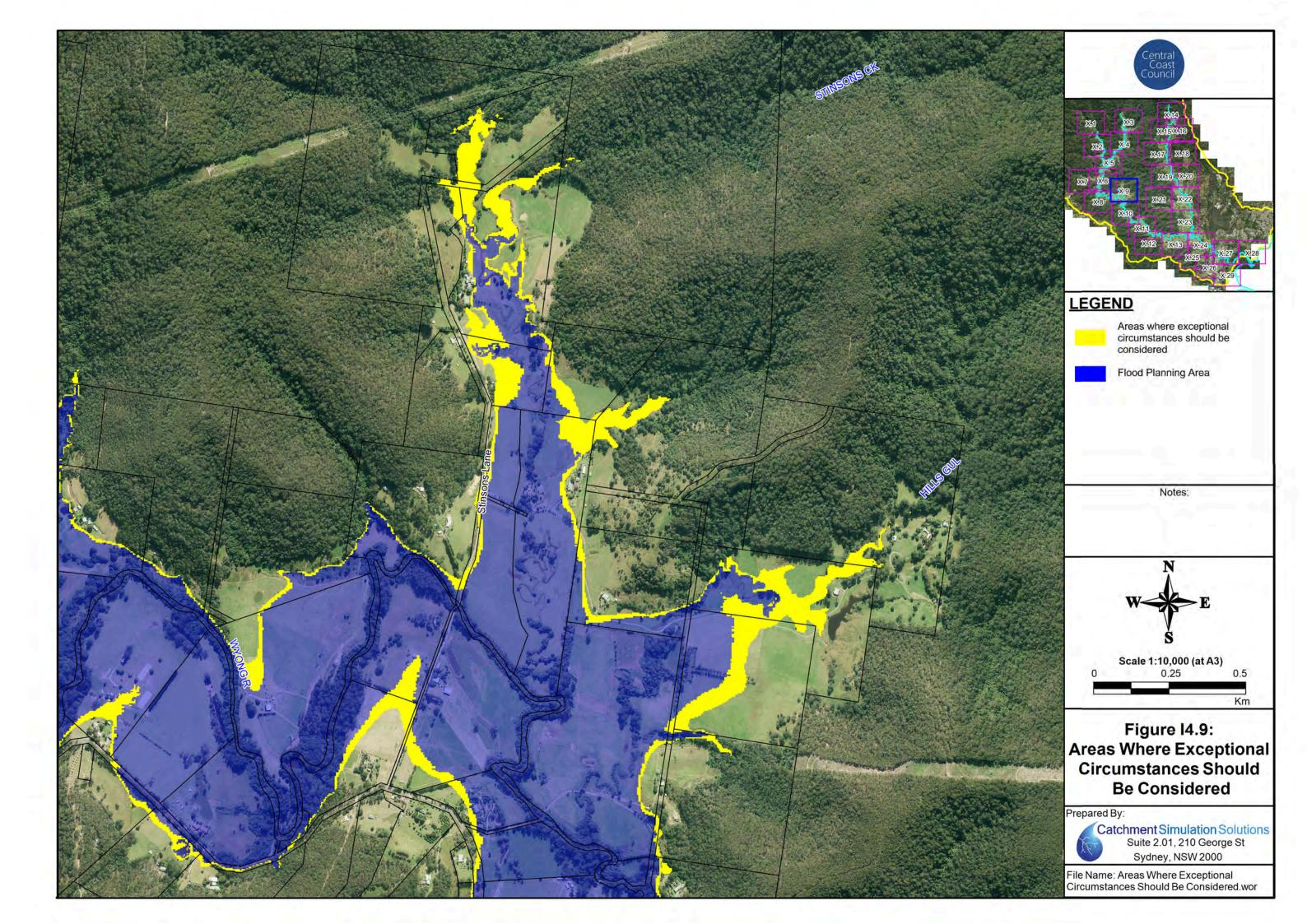


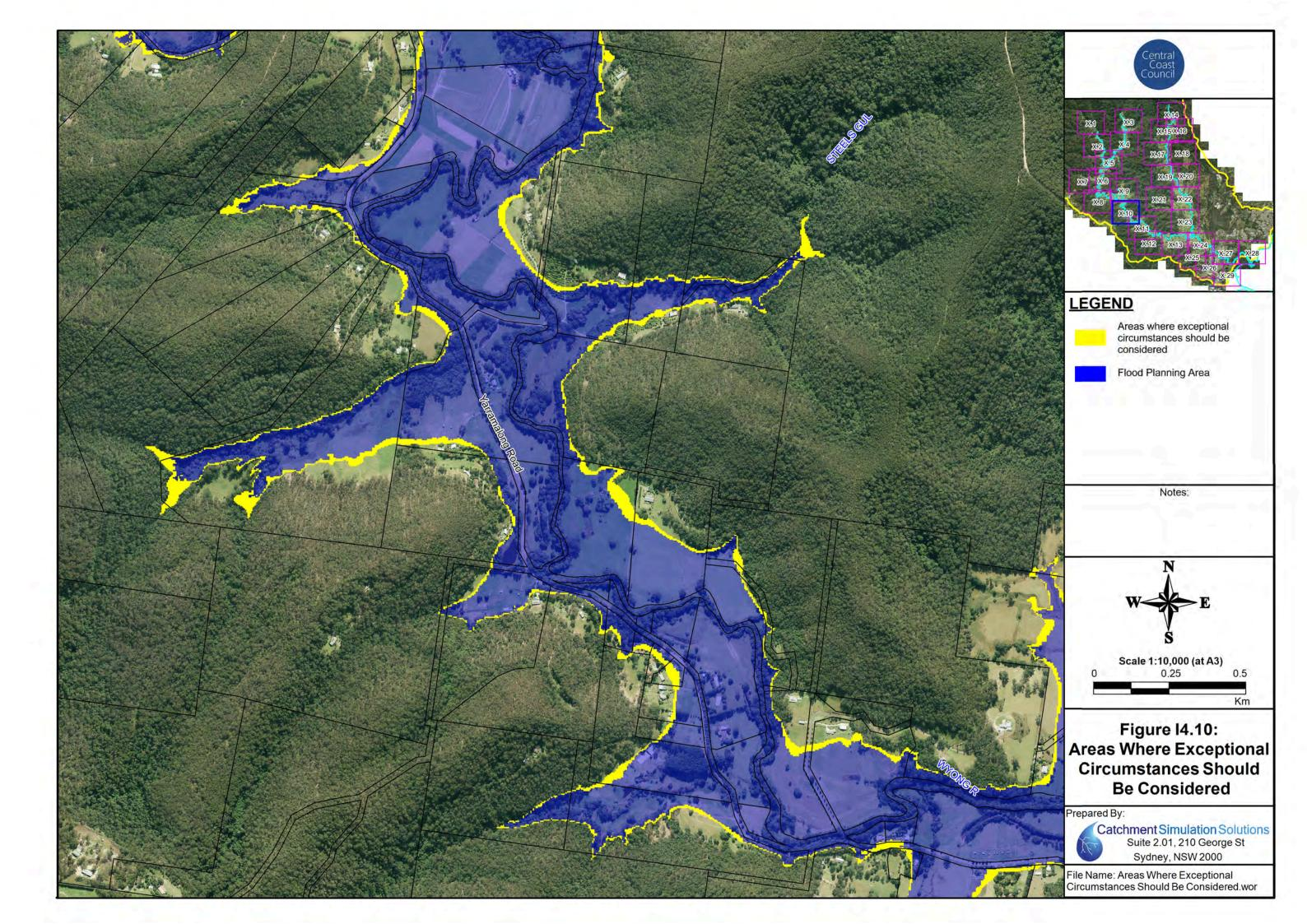


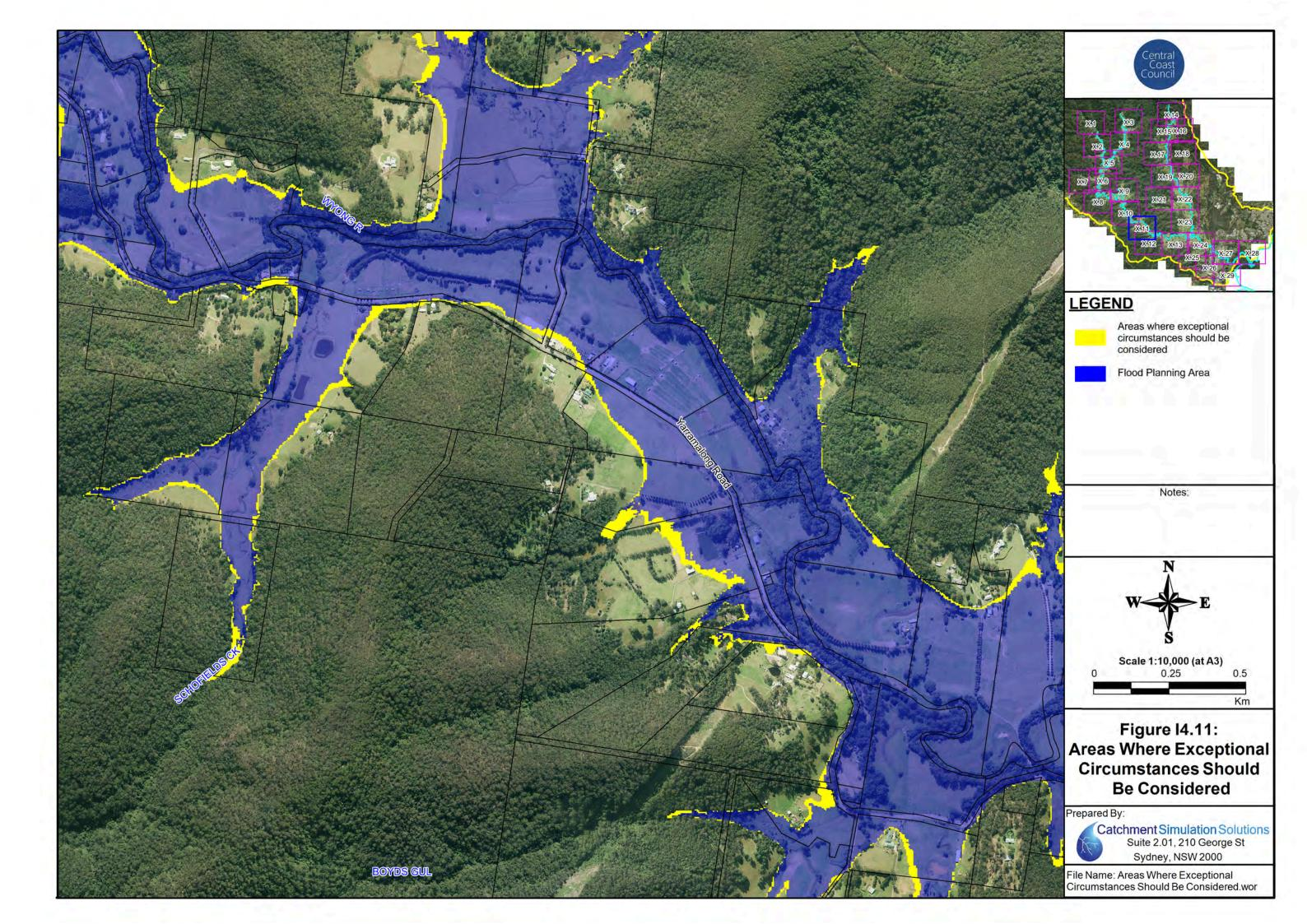


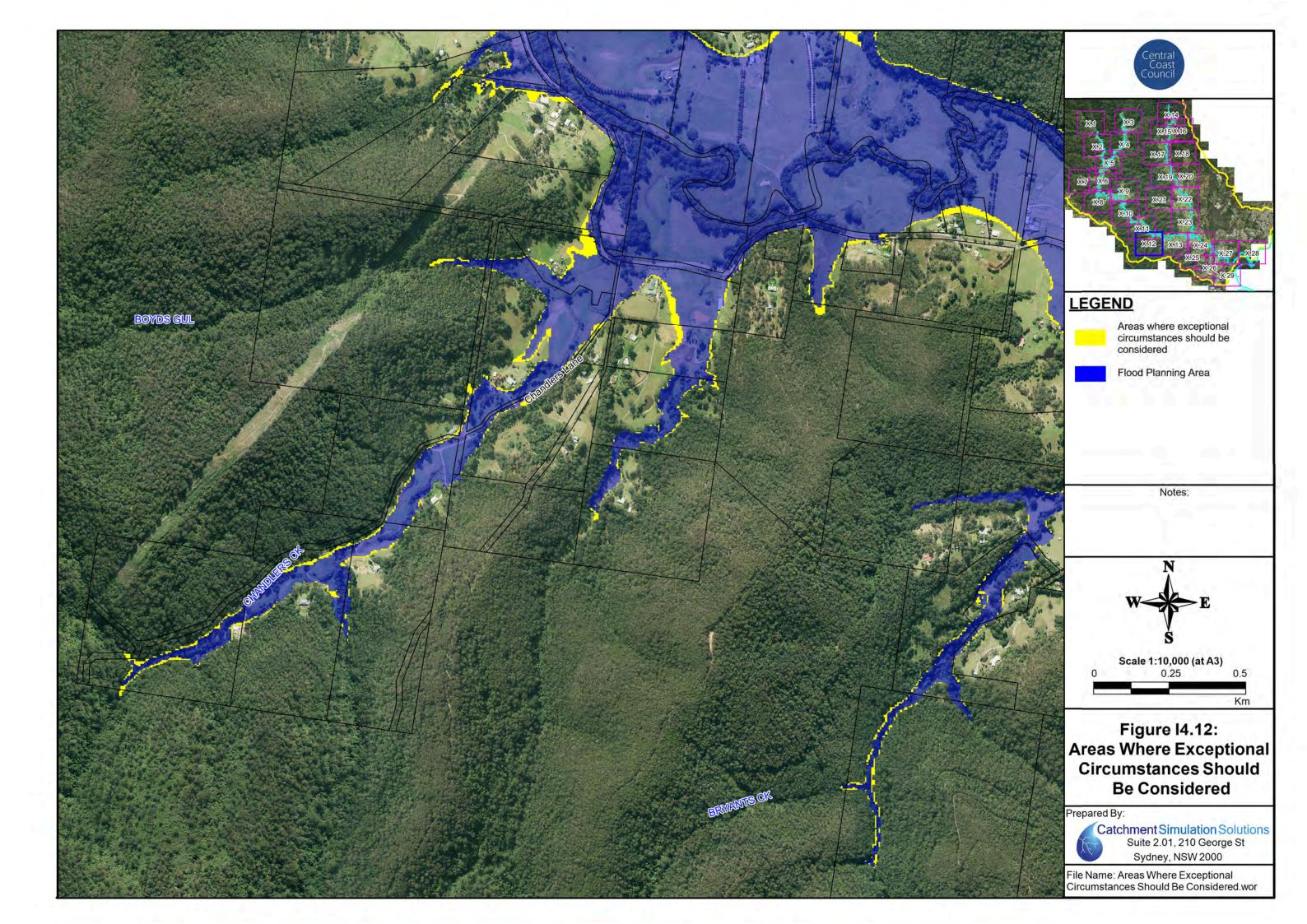


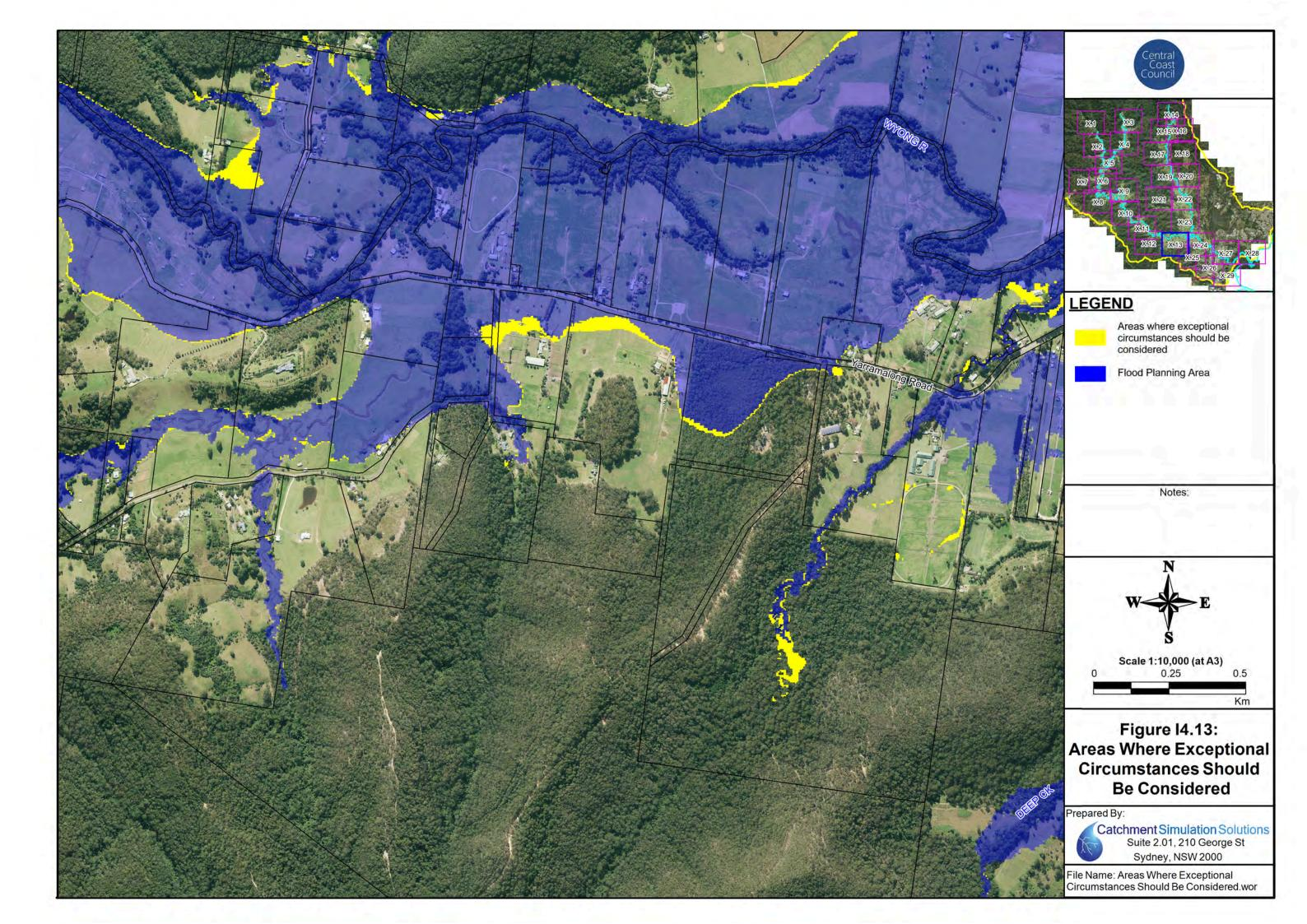


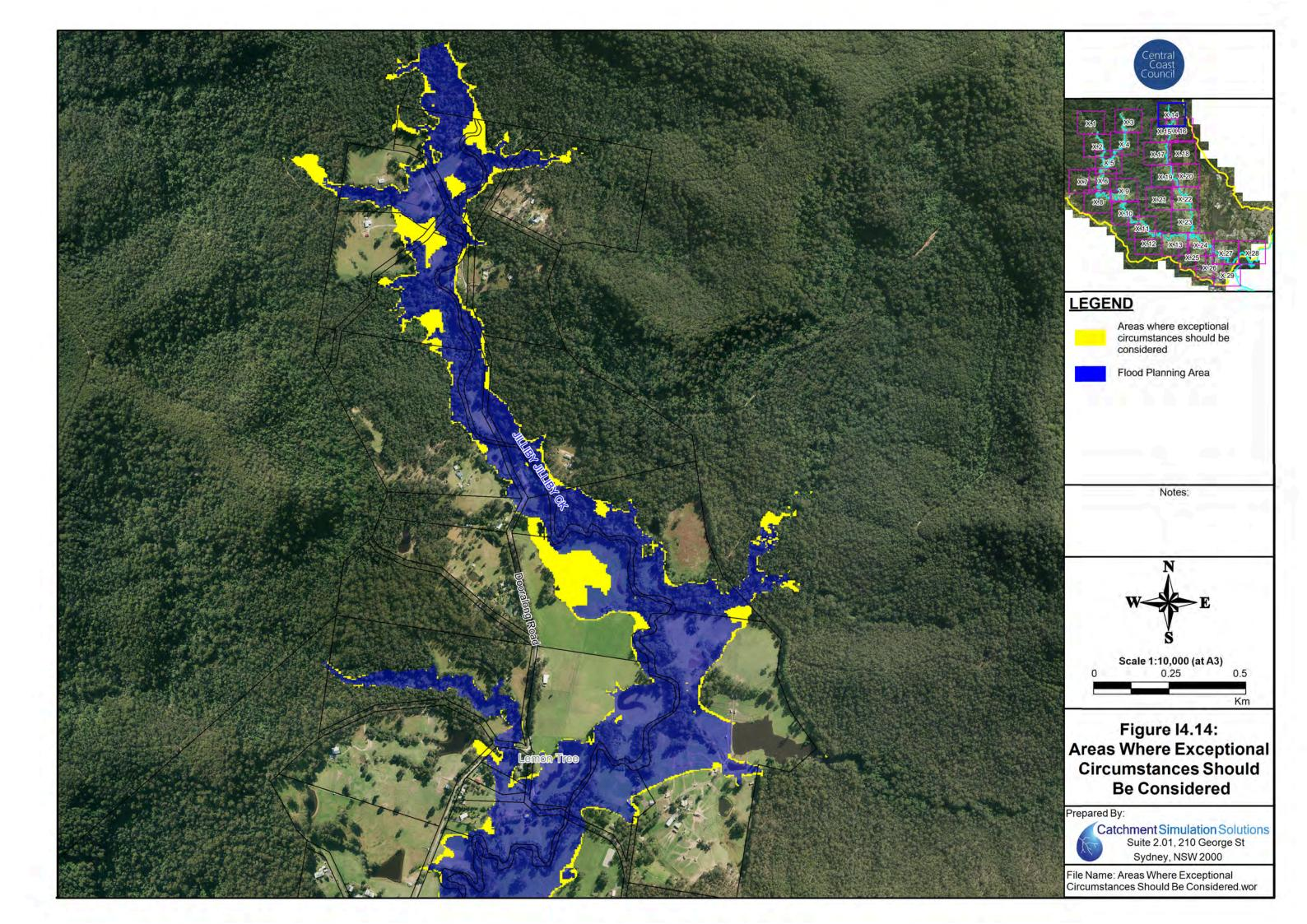


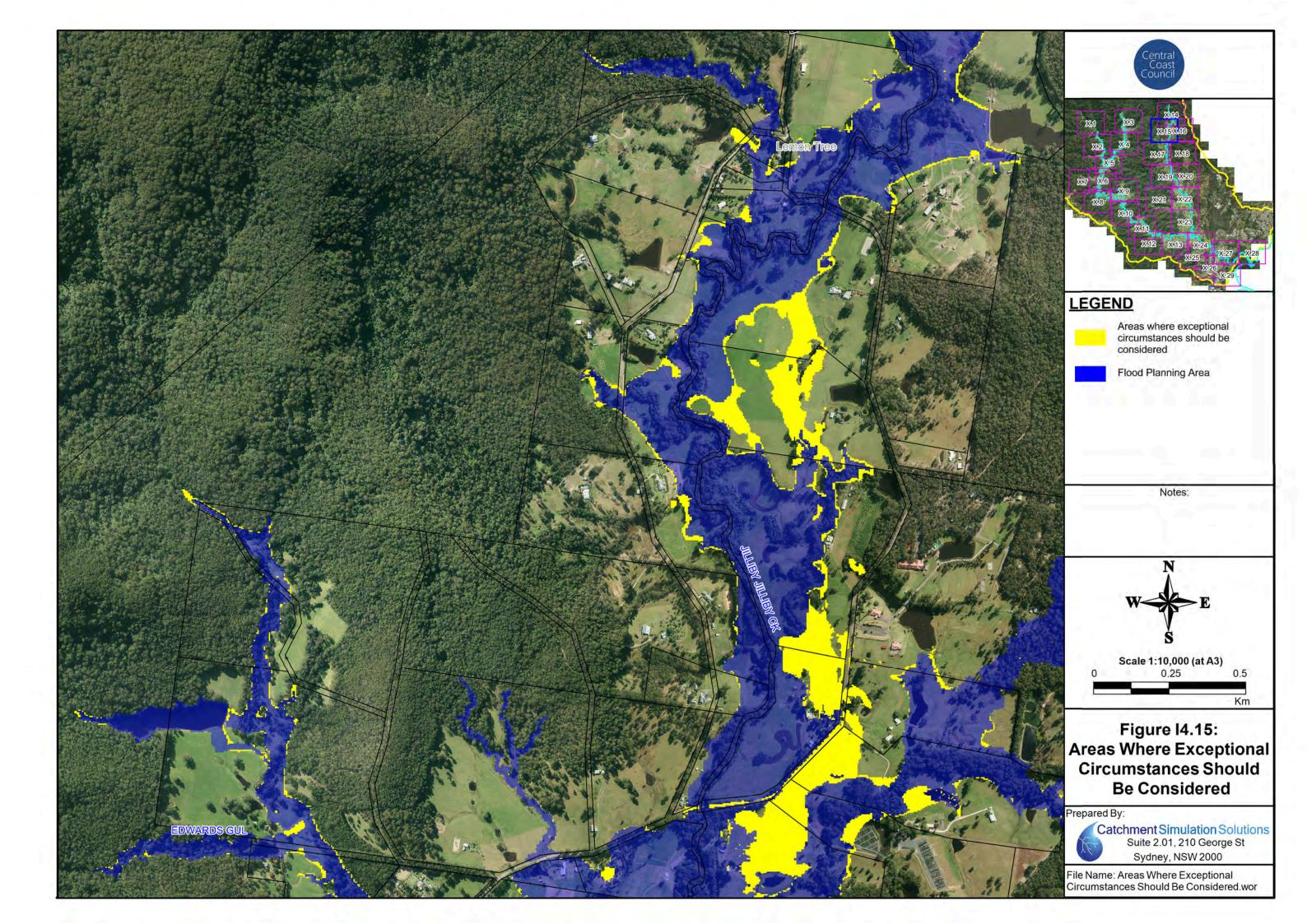


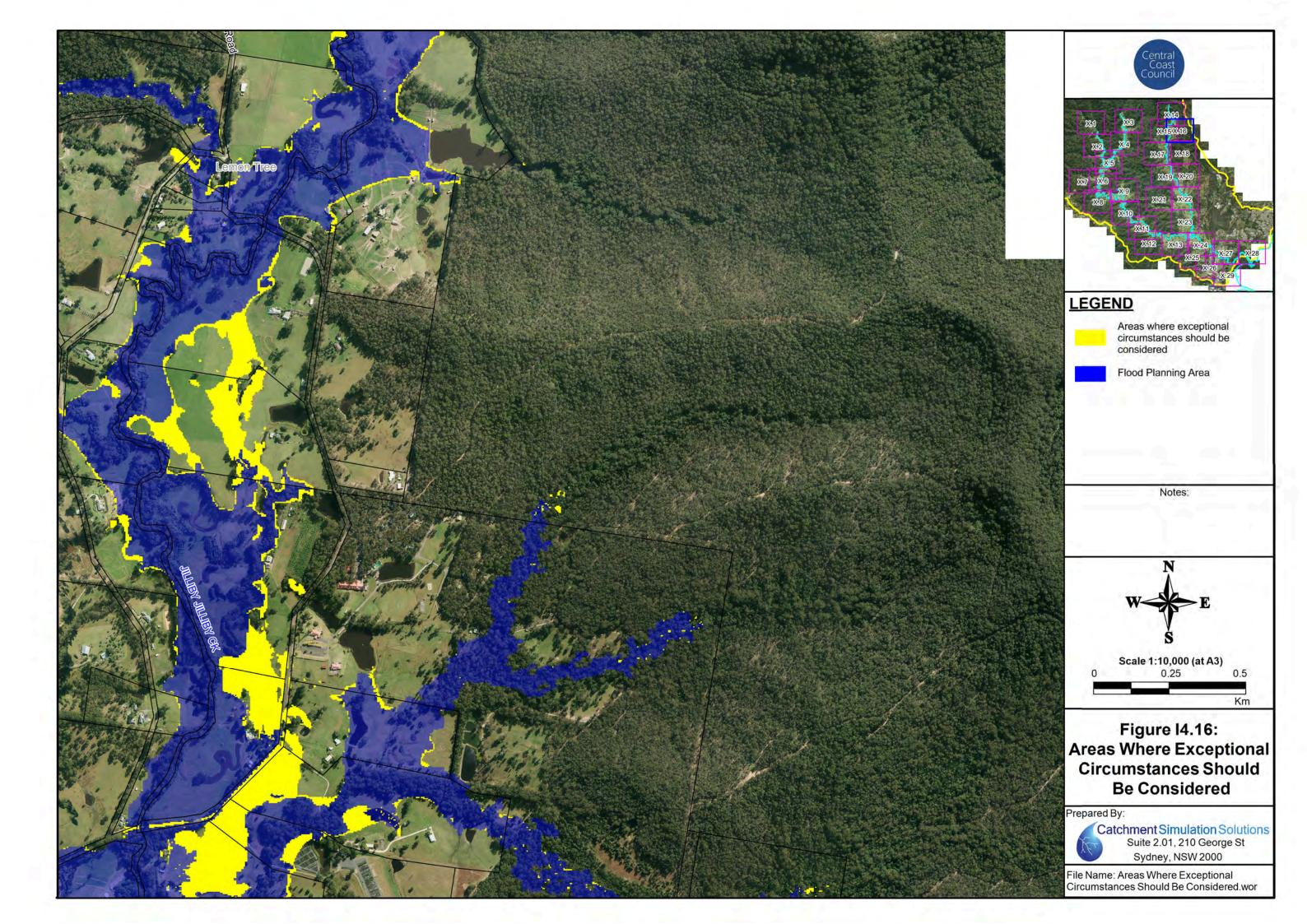


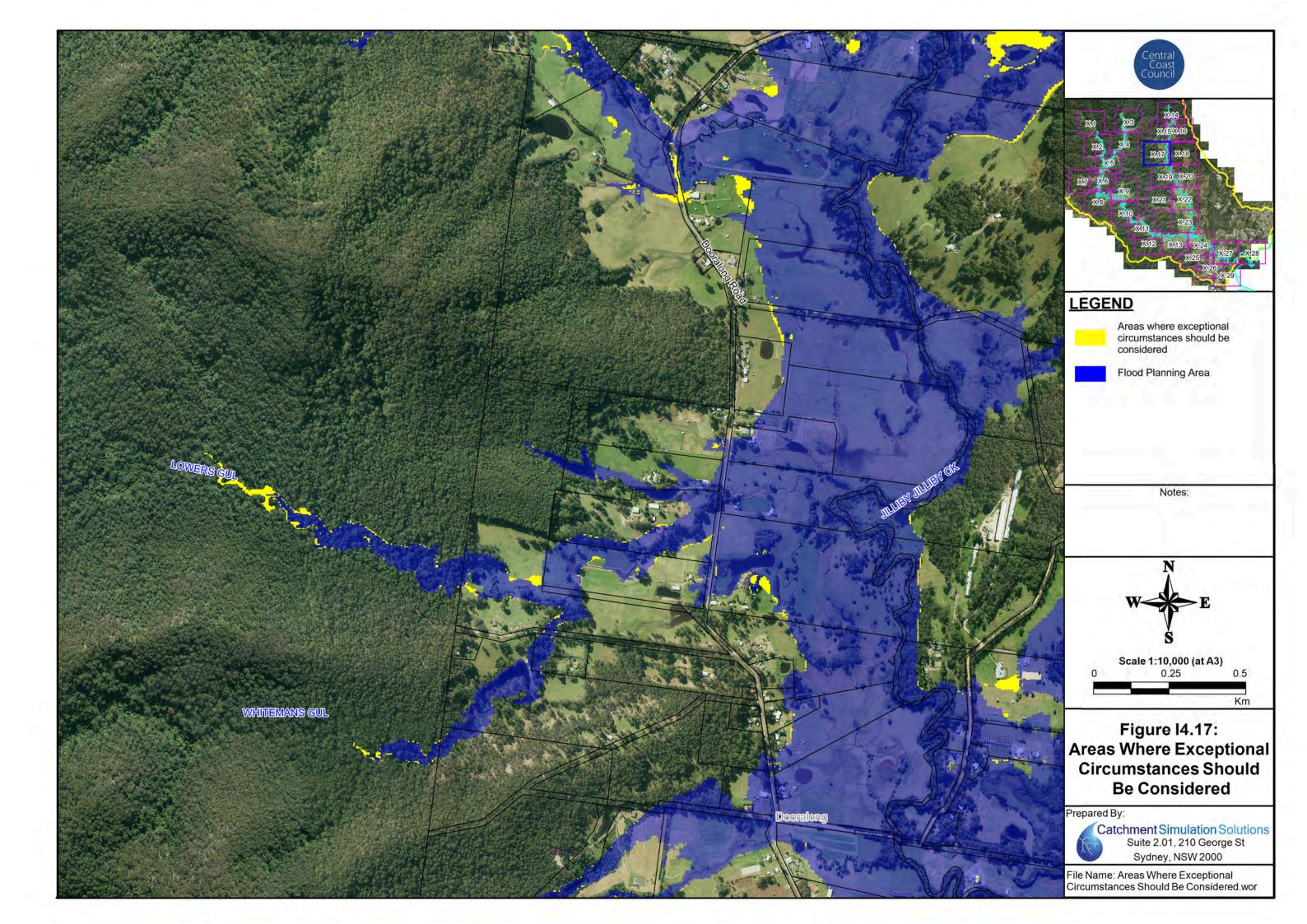


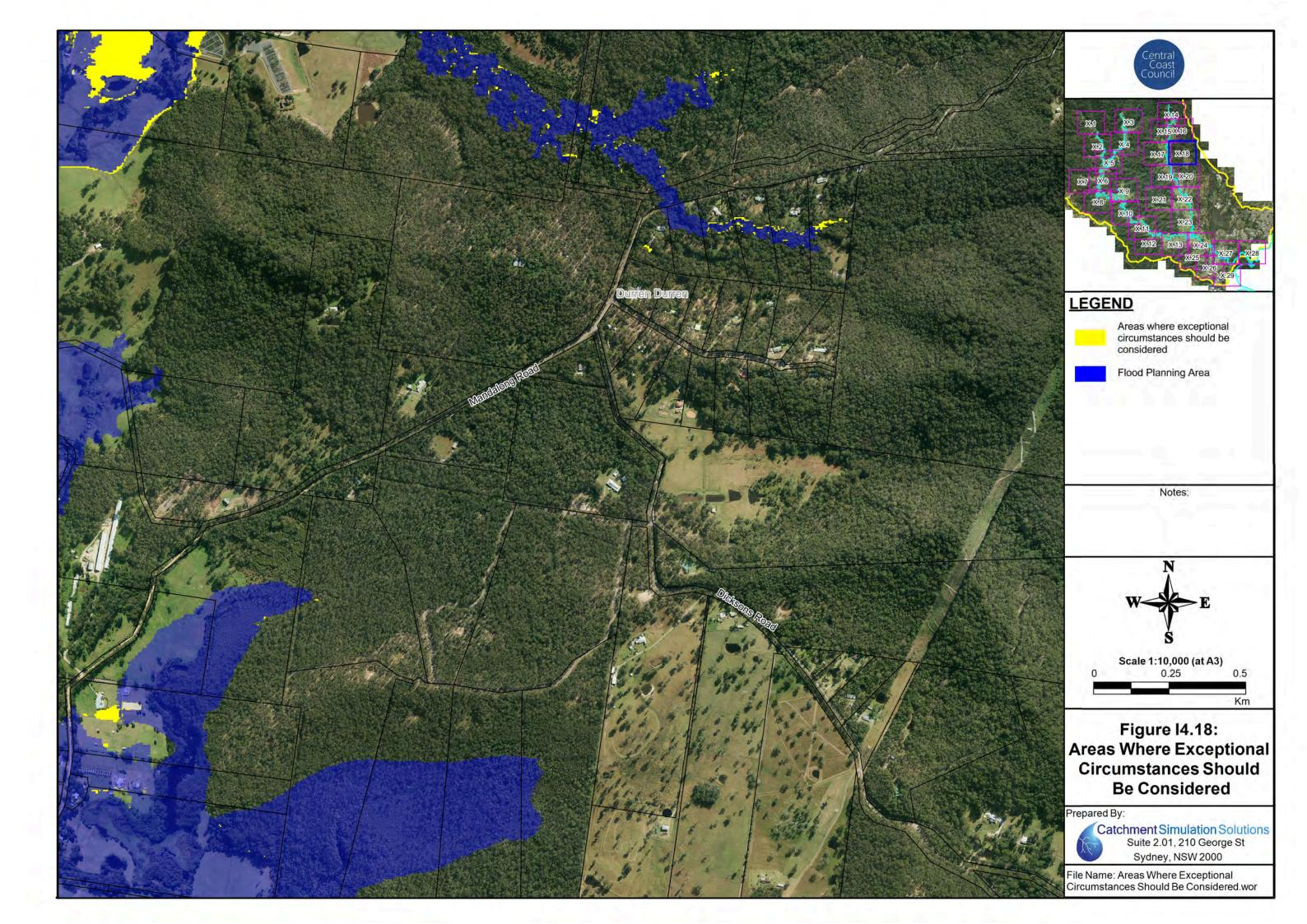


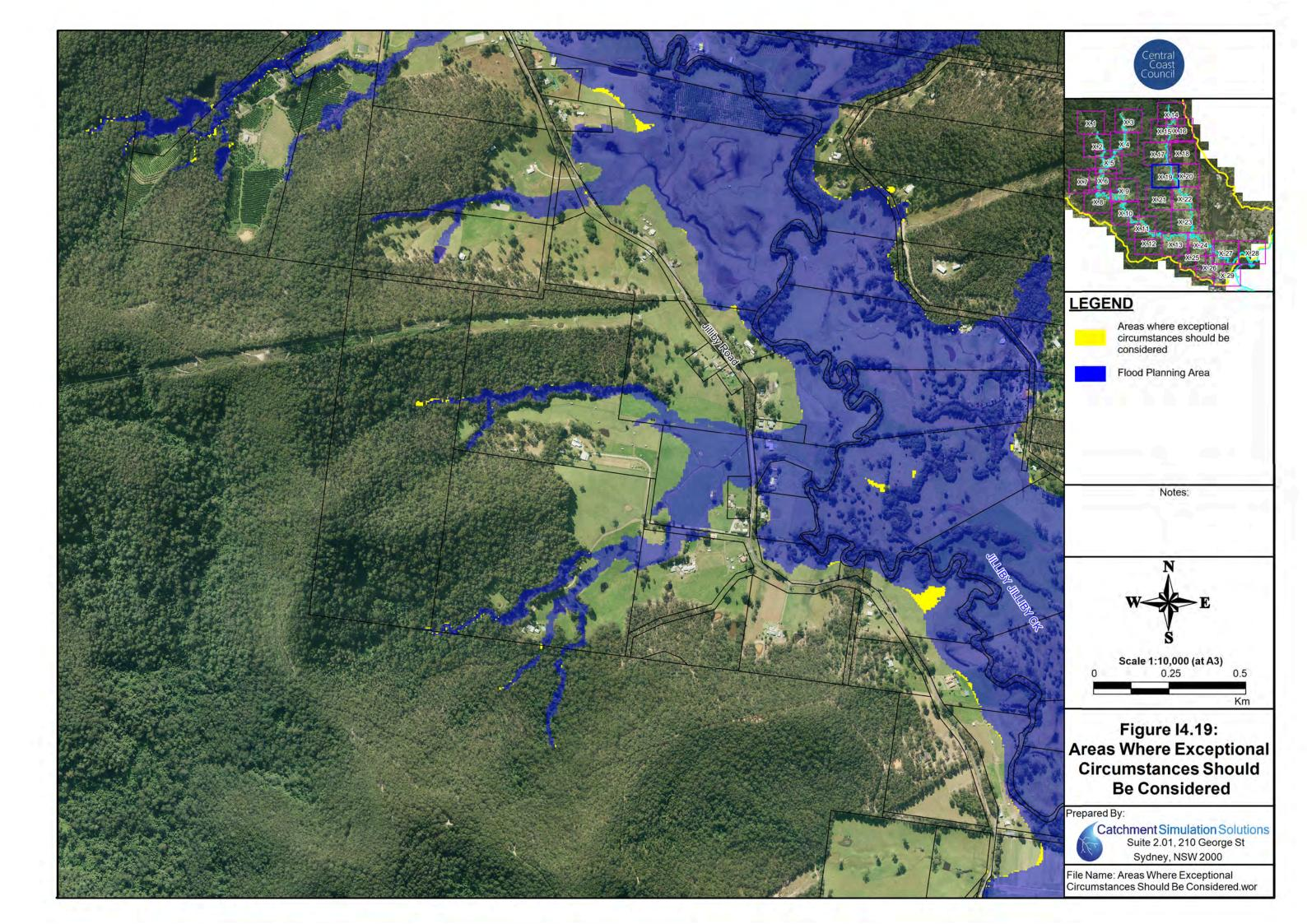


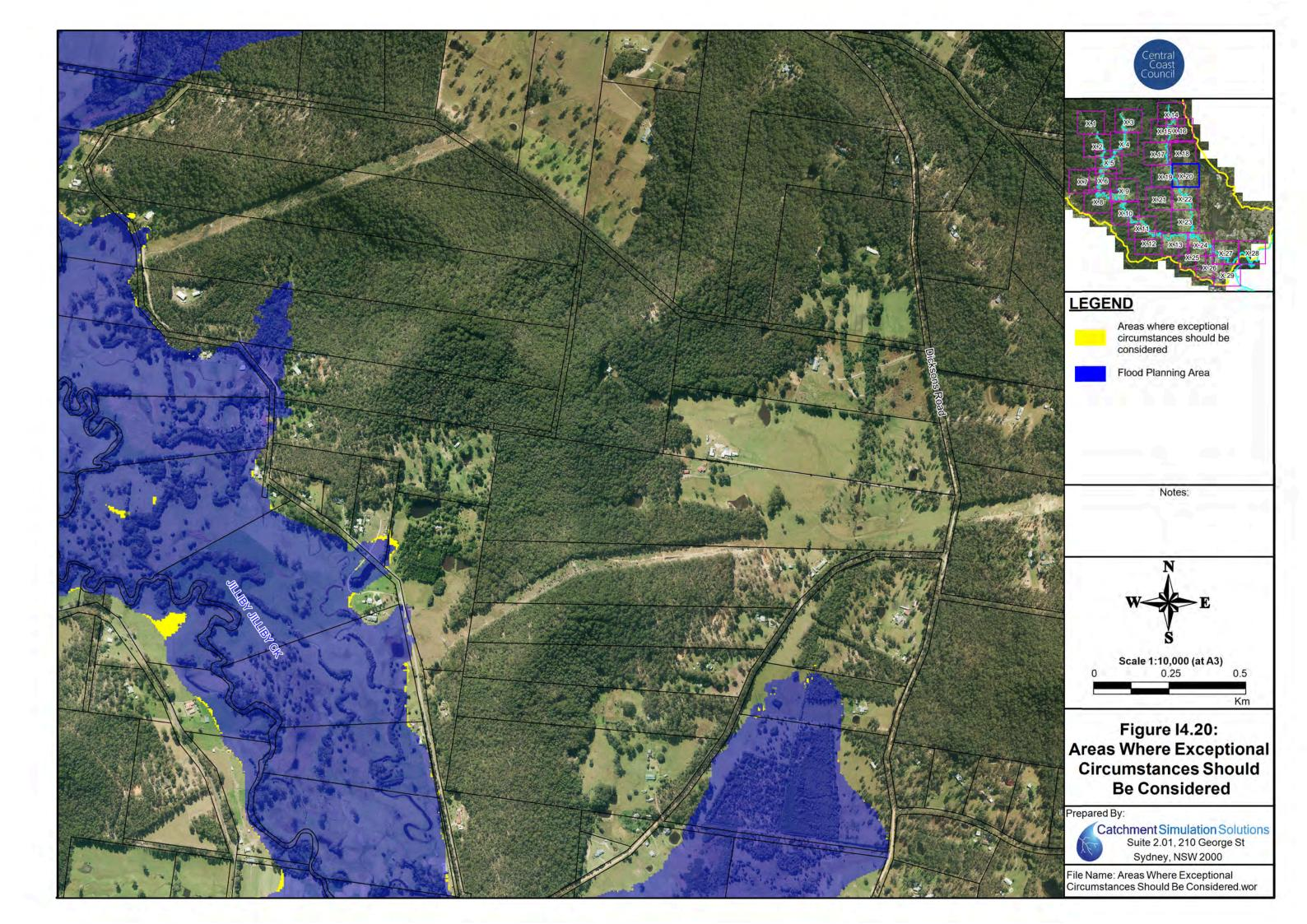


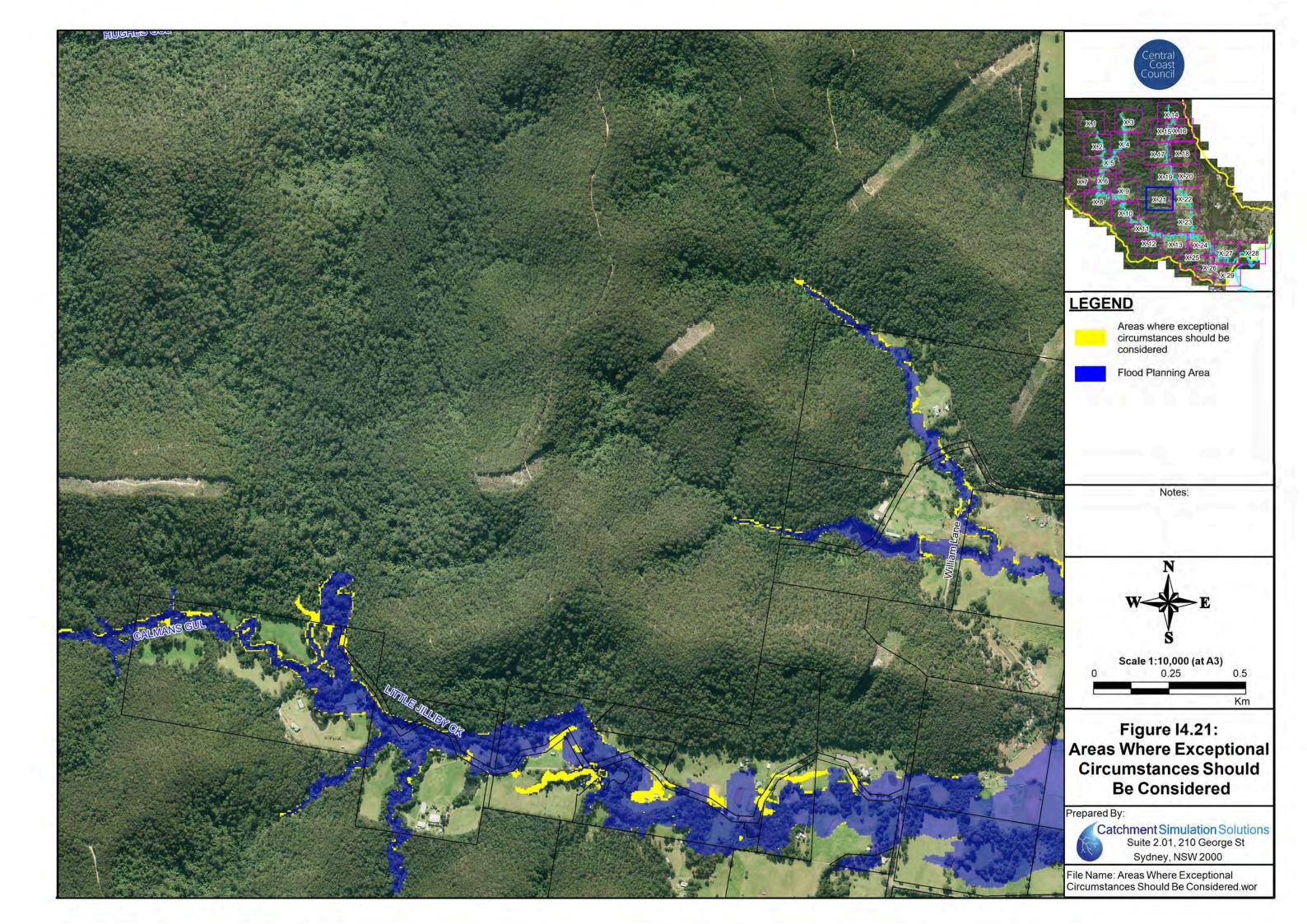


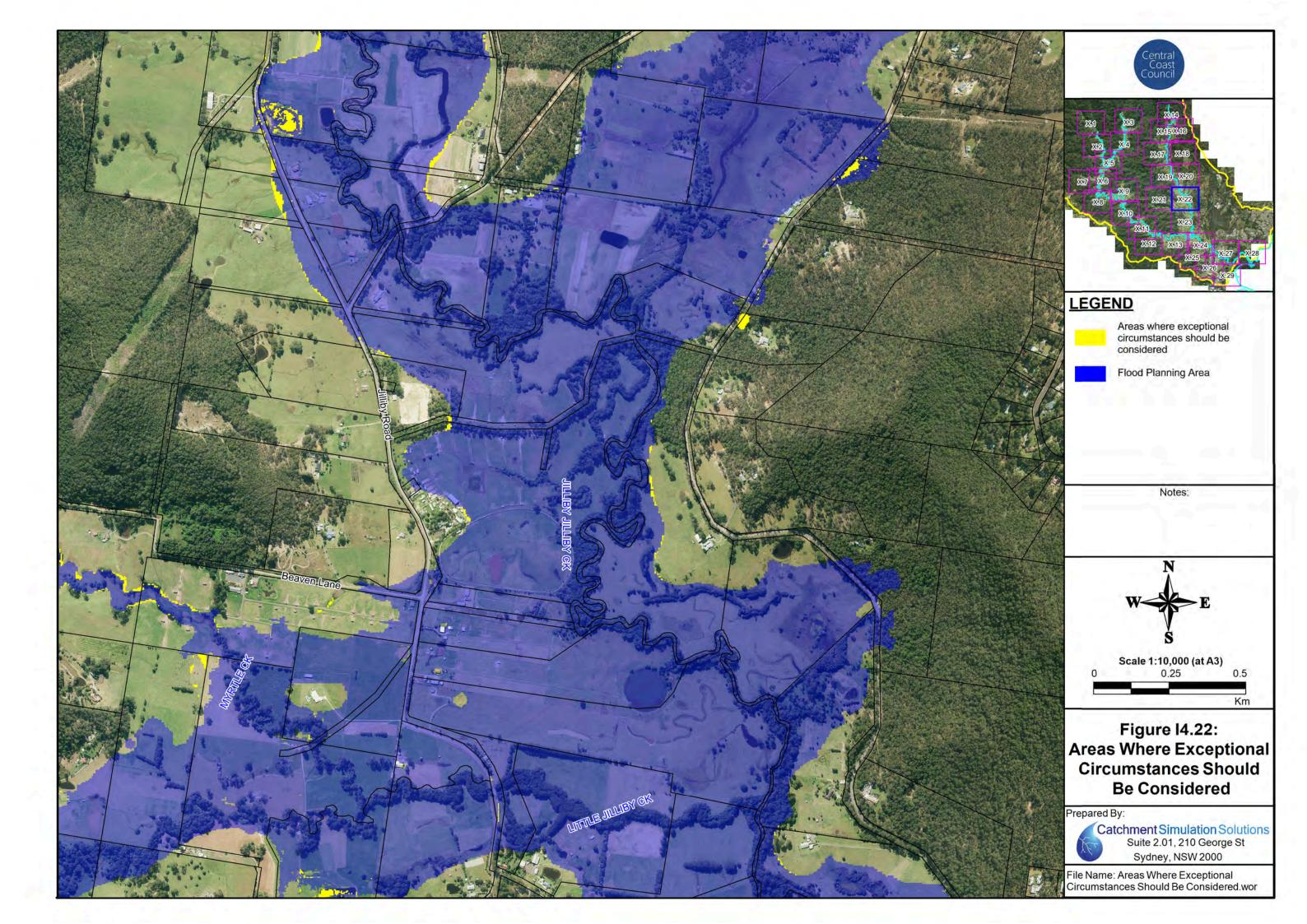


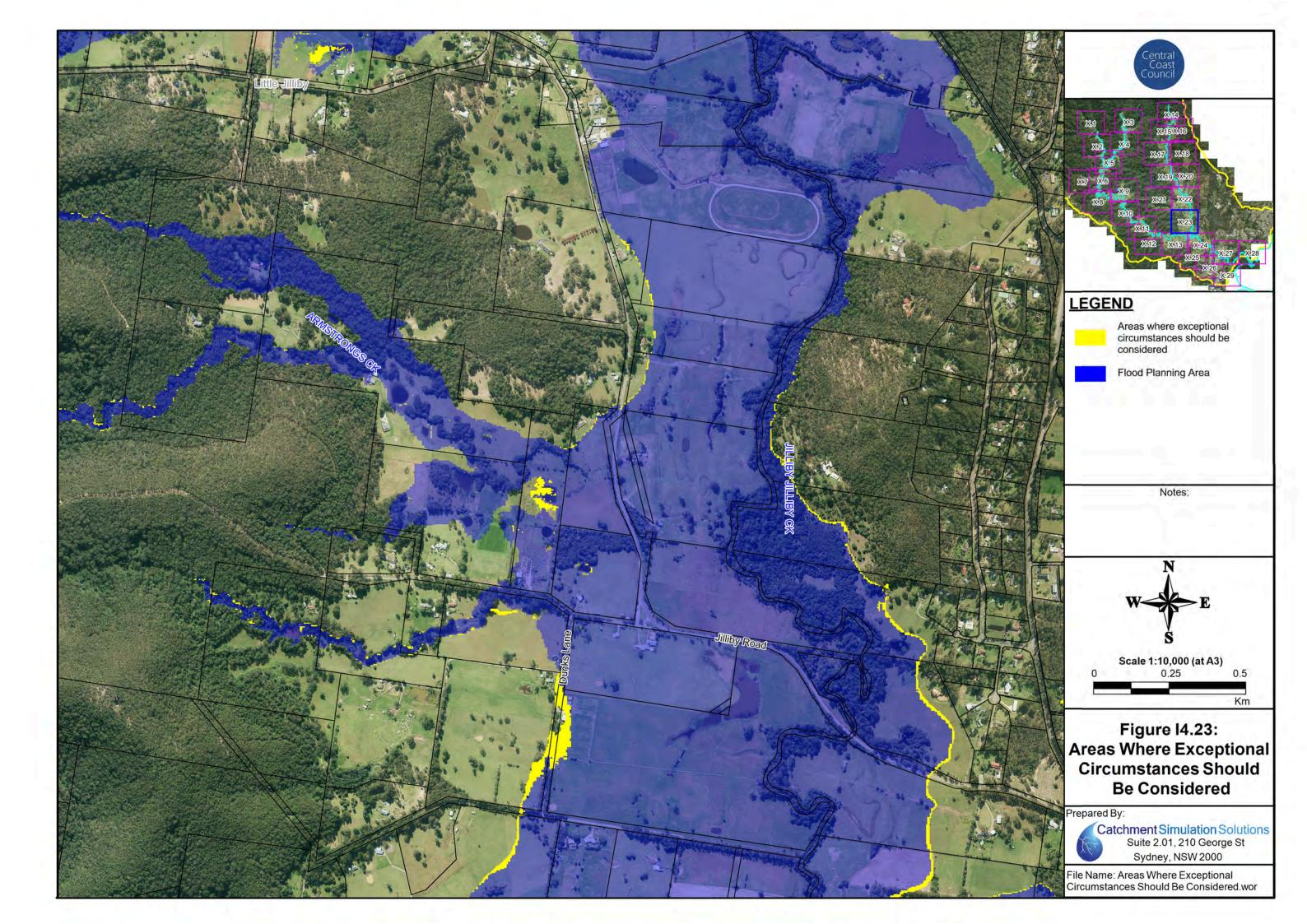


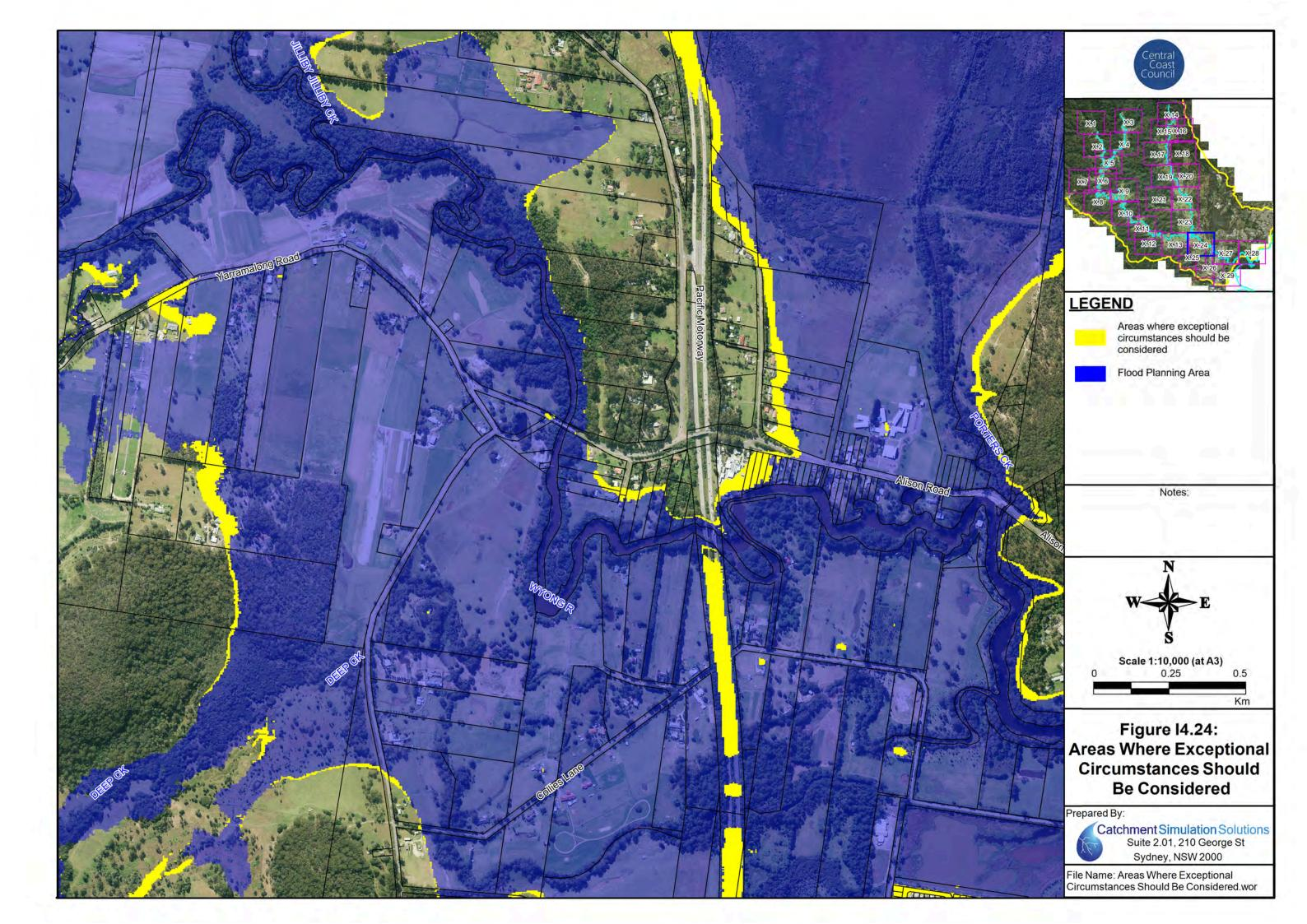


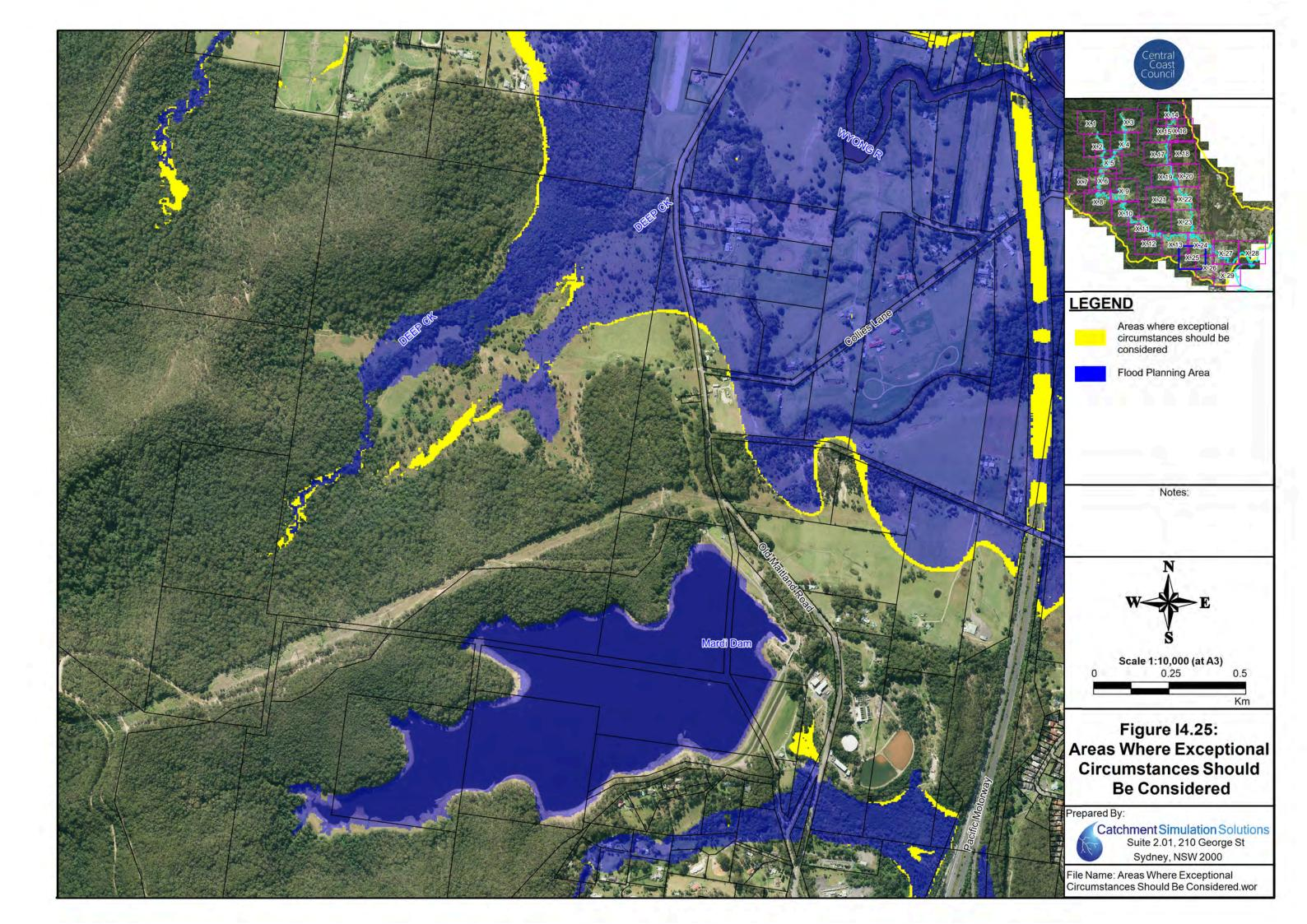


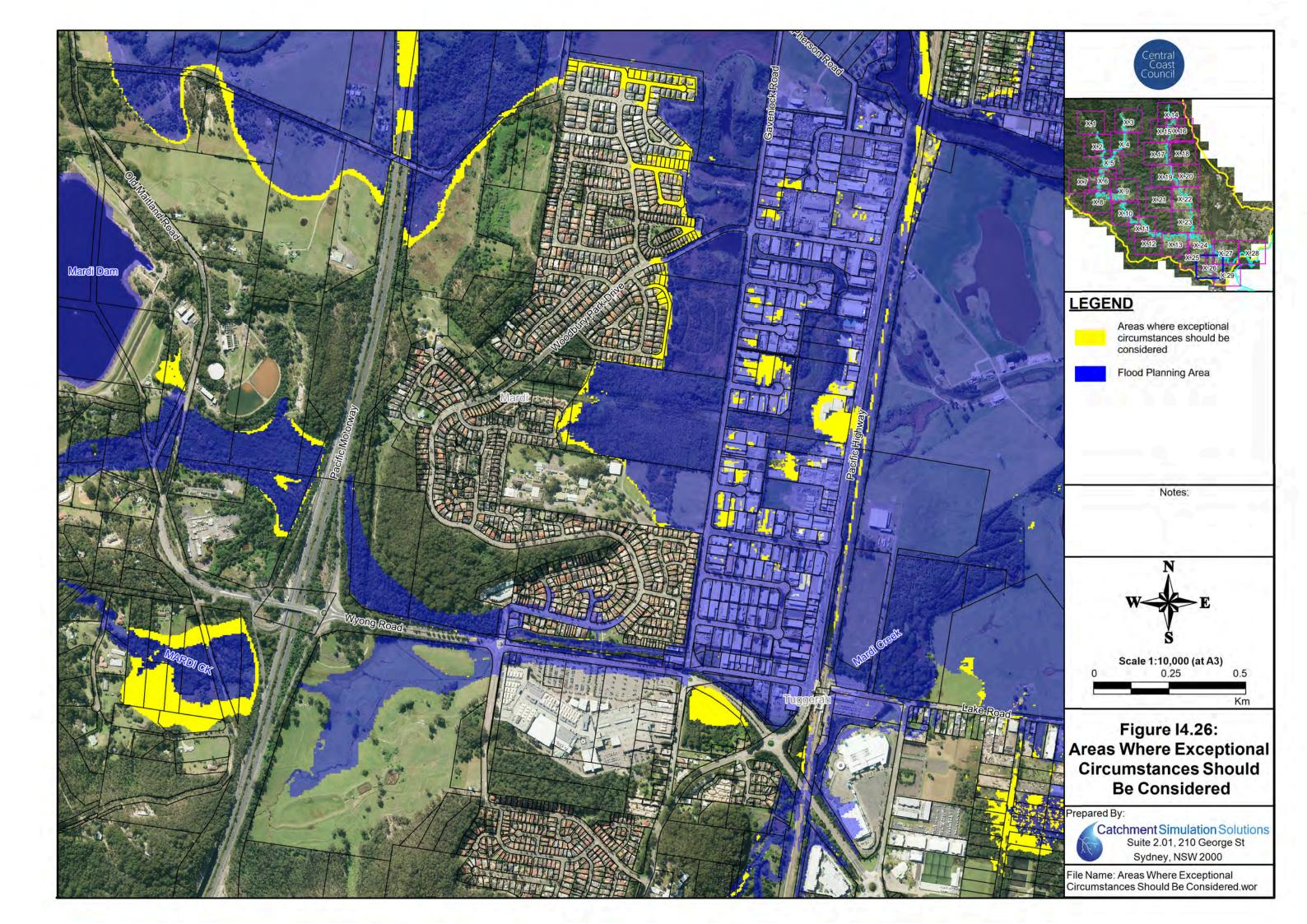


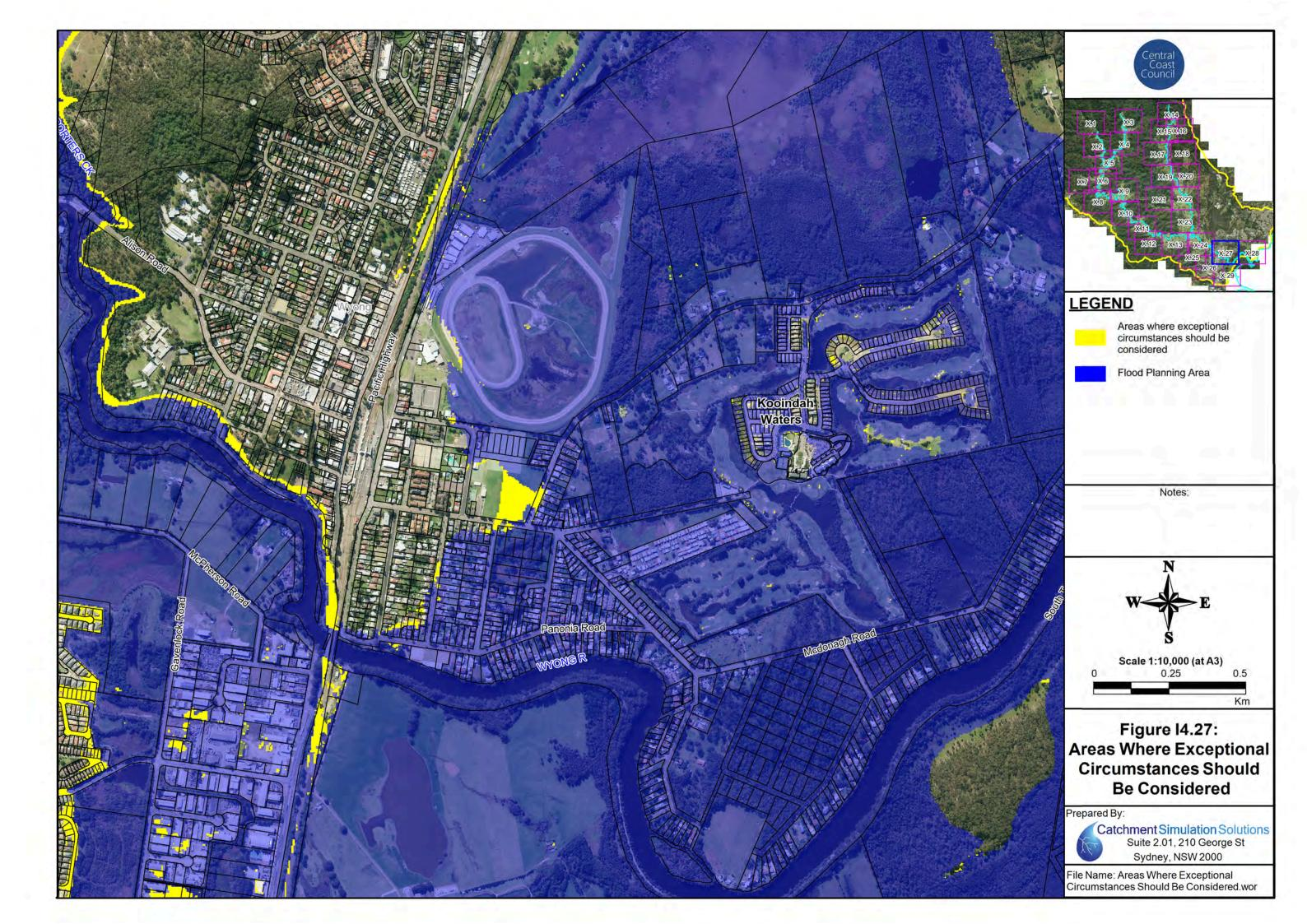


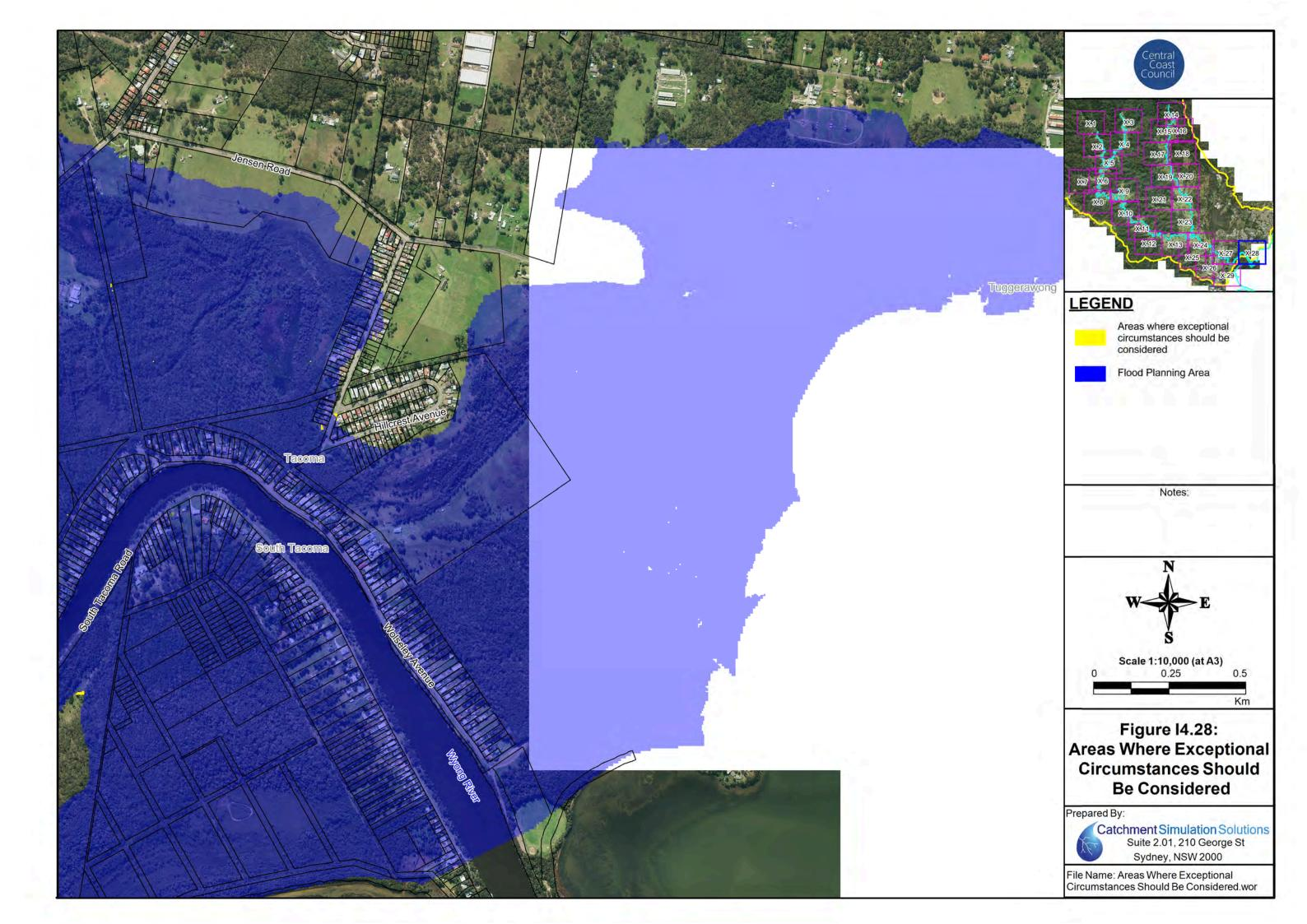


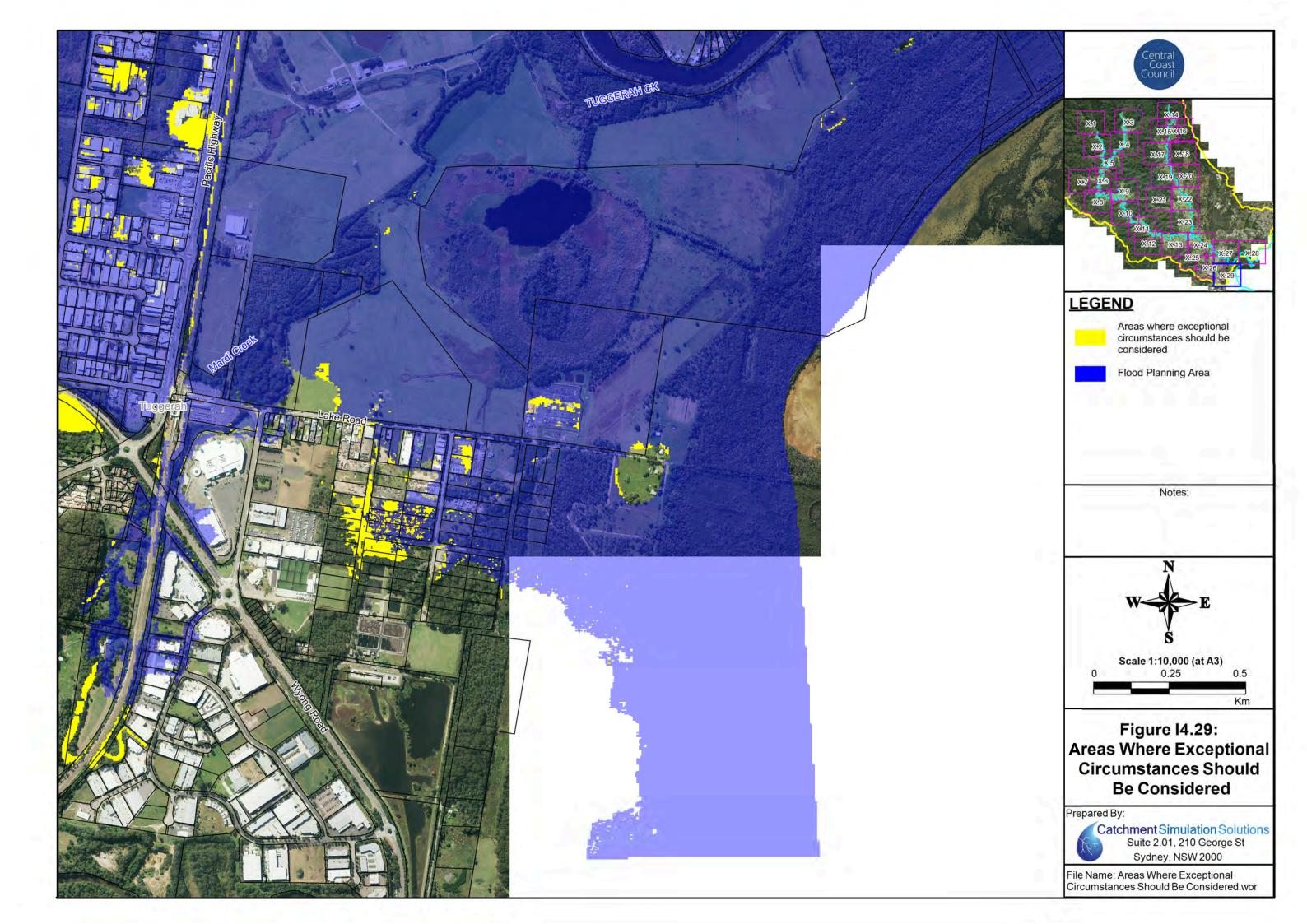






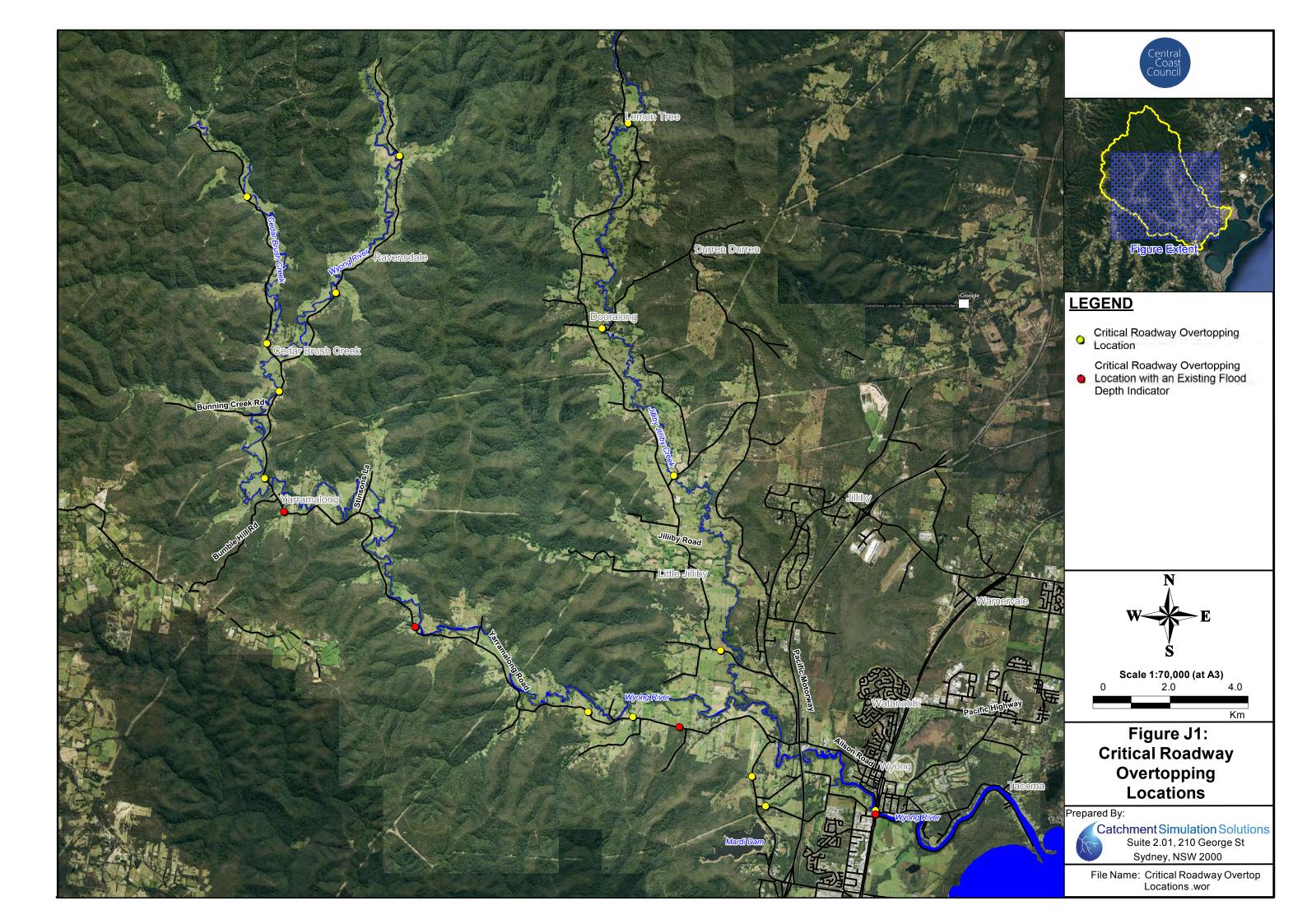


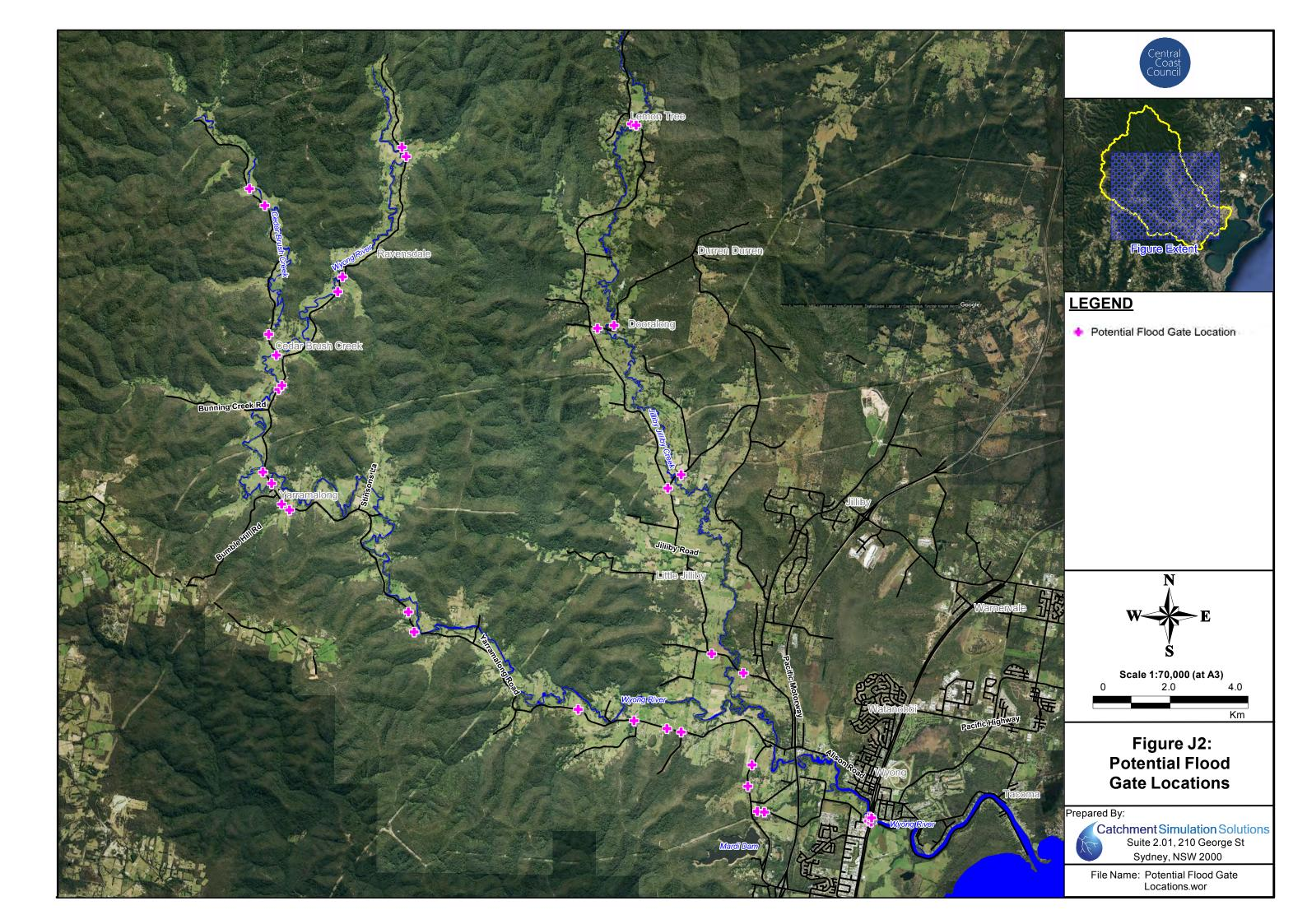




## MAP SET J

## RESPONSE MODIFICATION OPTIONS





## MAP SET K

Draft Floodplain Risk Management Plan

